Canadian Forest Products Ltd. Carrier Lumber Ltd. Conifex Inc. Dunkley Lumber Ltd. Takla Track & Timber Ltd.

Portions of the Prince George and Stuart Nechako Natural Resource Districts, Tree Farm Licence 30 and Community Forest Agreement K1N





FOREST STEWARDSHIP PLAN Approved November 14, 2017

Updated with Amendment 1 Submitted April 10, 2018

SIGNATURES OF PERSONS REQUIRED TO PREPARE PLAN

Submitting Forester

"I certify that I have reviewed this document and, while I did not personally supervise the work described, I have determined that this work has been done to the standards expected of a member of the Association of British Columbia Forest Professionals"

0 ORBUG SH KRATS IS I OLUSI'S SHANNON, BURBEE P.F.

Forestry Supervisor Canadian Forest Products Ltd.

Authorized Licensee Signature:

Peter Baird, R.P.F. General Manager, Forest Planning Forest Management Group Canadian Forest Products Ltd. Signing Authority

Authorized Licensee Signature:

Cheryl Hodder, R.P.F Planning & Silviculture Manager Conifex Inc. Signing Authority

Authorized Licensee Signature:

Peter Beird, R.P.F. Operations Manager Takla Track & Timber Ltd. Signing Authority

Authorized Licensee Signature

Authorized Licensee Signature:

Jason Gordon, R.P.F. Woodlands Manager Carrier Lumber Ltd. Signing Authority

Æ

Doug Perdue R.P.F. Chief Forester Dunkley Lumber Ltd. Signing Authority

April 10, 2018

TABLE OF CONTENTS

SIG	NATURES OF PERSONS REQUIRED TO PREPARE PLAN	. 11
1	INTERPRETATION	. 4
2	DATE OF SUBMISSION, COMMENCEMENT OF TERM & TERM OF THE FSP	.4
3	APPLICATION OF THE FOREST STEWARDSHIP PLAN	. 5
4	IDENTIFYING FOREST DEVELOPMENT UNITS	.6
5	RESULTS AND STRATEGIES	.8
5.1	Order Establishing Landscape Biodiversity Objectives for the Prince George Timber Supply Area	
5.2	Provincial Non-Spatial Old Growth Objective	
5.3	Old Growth Management Areas (OGMA)	
5.4	Old Forest Retention in the Herrick Old Growth Reserves	
5.5	Objectives Set By Government for Wildlife and Biodiversity – landscape level	
5.6	Objectives Set By Government for Wildlife and Biodiversity – stand level	
5.7	Objectives Set by Government for Soils	
5.8	Objectives Set By Government for Wildlife	
5.9	Objectives Set By Government for Water, Fish, Wildlife, and Biodiversity within Riparian Areas	
5.10		
5.11		
5.12		
5.13		
5.14		
5.15		
5.16		f
6	MEASURES	21
6.1	Measures for Preventing the Introduction or Spread of Invasive Plants	.21
PRIC	RITY RATING	
6.2	Measures to Mitigate the Loss of Natural Range Barriers	.22
7	STOCKING REQUIREMENTS	22
7.1	General Standards	
7.2	Variations from General Standards	
AP	PENDIX A: REGENERATION AND FREE GROWING STOCKING STANDARDS EVEN AGE STANDARDS	ED
AP	PENDIX B: REGENERATION AND FREE GROWING STOCKING STANDARDS UNEVEN AGED STANDARDS	27
API	PENDIX C: REGENERATION AND FREE GROWING STOCKING STANDARDS ENHANCE STANDARDS	
AP	PENDIX D: AGREEMENT K1N REGENERATION AND FREE GROWING STOCKING STANDARDS	34
AP	PENDIX E: STANDARD UNIT SPECIFIC REGENERATION AND FREE GROWING STOCKING STANDARDS	40

APPENDIX F: FPRA SECTION 196.1 BLOCKS	41
APPENDIX G: FPRA SECTION 196.2 BLOCKS	42
APPENDIX H: FOREST STEWARDSHIP PLAN MAPS	45

1 INTERPRETATION

- 1.1 In this Forest Stewardship Plan:
 - "Agreements" means the Forest Licences, Tree Farm Licences and Community Forest Agreements listed in Table 1.
 - "Agreement holders" means the companies listed in Table 1 and/or their successors or assigns.
 - "Commencement of Term" means the date the Term of this FSP begins, as specified in Paragraph 2.3.
 - "FDU" means a Forest Development Unit as defined in the Forest Planning and Practices Regulation BC. Reg. 14/2004 consolidated to March 18, 2005.
 - "FPC" means the Forest Practices Code of British Columbia Act RSBC 1996 c 159.
 - "Forest Health Factors" means biotic and abiotic influences on the forest that are usually naturally occurring components of forest ecosystems. Biotic influences include fungi, insects, plants, other animals, bacteria, and nematodes. Abiotic influences include frost, snow, fire, wind, sun, drought, pollution, nutrient problems, and human-caused injury.
 - "FPPR" means the Forest Planning and Practices Regulation BC. Reg. 14/2004 consolidated to March 18, 2005.
 - "FRPA" means the Forest and Range Practices Act SBC, 2002 consolidated to November 24, 2005.
 - "FSP" and "FSP 2" mean this Forest Stewardship Plan.
 - "February 2006 FSP" means the Forest Stewardship Plan approved on February 2006 and in effect until its replacement with FSP 2.
 - "Qualified Registered Professional" a person holding an accreditation bestowed to them by a professional association constituted under an act.
 - "Qualified Person" a person who possess the specified knowledge, skills, training and experience and other requirements to perform a specified type of works as set out by the Agreement Holder or while under the supervision of a qualified registered professional.
 - "Survival" (of a species) means the continuation of life or existence of a species not individuals.
 - "Term" means the period specified in Paragraph 2.3.
- 1.2 In this FSP, the singular includes the plural and the plural includes the singular, unless the context indicates otherwise.

2 DATE OF SUBMISSION, COMMENCEMENT OF TERM & TERM OF THE FSP

- 2.1 The date of submission of this Forest Stewardship Plan (this "FSP") is April 10, 2018.
- 2.2 The Commencement of Term for this FSP is November 14, 2017.
- 2.3 The Term of this FSP is 5 years from the Commencement of Term.

3 APPLICATION OF THE FOREST STEWARDSHIP PLAN

3.1 Subject to Paragraph 4.1 and 4.2 this FSP applies to the Agreement Holders and Agreements indicated in the following table:

able 1:	
Agreement Holder	Agreement
Canadian Forest Products Ltd.	FL A40873
Canadian Forest Products Ltd.	FL A18165
Canadian Forest Products Ltd.	FL A18167
Canadian Forest Products Ltd.	FL A33801
Canadian Forest Products Ltd.	FL A18157
Takla Track & Timber Ltd.	FL A27823
Carrier Lumber Ltd.	FL A18158
Takla Development Corporation	FL A62356
Canadian Forest Products Ltd.	TFL 30
Conifex Inc.	FL A77955
1040804 B.C. Ltd.	FL A93557
Dunkley Lumber Ltd.	FL A18160
Dunkley Lumber Ltd.	FL A18169
Xsu-wii-ax Forest Products Ltd.	FL A70349
Tano T'enneh Limited Partnership	FL A90812
Tano T'enneh Limited Partnership	Community Forest K1N
Tano T'enneh General Partner Corporation	First Nations Woodland License N2E
Sasuchan Development Corporation	FL A93061

- 3.2 For the purposes of section 197 (4) of the FRPA, no other requirements are specified.
- 3.3 For the purposes of section 197 (5) of the FRPA,
 - (a) the stocking standards in the February 2006 FSP apply to all Section 197 cutblocks if the cutblock is the subject of a site plan prepared on or after December 17, 2002, or became subject to the Bark Beetle Regulation on or after December 10, 2001 except for those found in the following table.

Т	able 2:			
	Forest Licence	Cutting Permit	Block ID	Applicable FDU
	A40873	982	TAKB03 : 100, 102, 107, 118, 127, 128, 129, 131, 135, 136, 137, 140, 142, 143	A
	A40873	982	CARB03-222, 400,	A

- (b) The Chief Forester Standards for Seed Use will be used for all blocks planted after April 1, 2005.
- 3.4 For the purposes of section 197 (7) of the FRPA,
 - (a) the results, strategies, measures and stocking requirements of FSP 2 apply to each agreement holders cutblock if

- (i) harvesting on the cutblock has not commenced,
- (ii) the cutblock is subject to a site plan or silviculture prescription that was prepared before the Date of Commencement of the February 2006 FSP, and
- (iii) the cutblock is subject to a cutting permit that was issued before the Date of Commencement of the February 2006 FSP.
- (b) the results, strategies and measures of FSP 2 apply to each road that is the subject of a road permit granted to an Agreement Holder if the road permit was granted before the approval of this FSP, and is still in effect on the Commencement of Term of FSP 2.

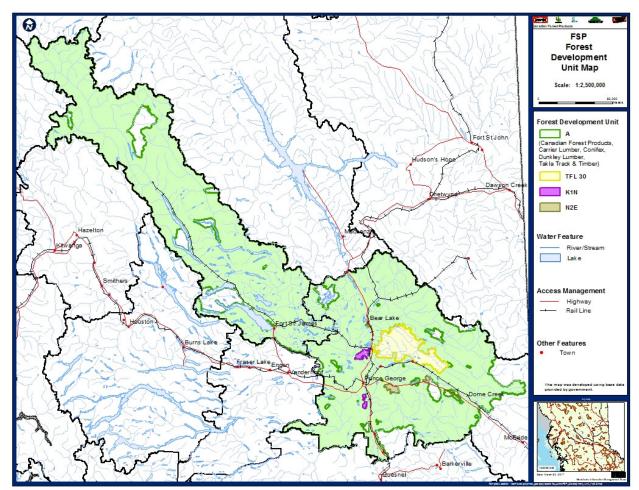
4 IDENTIFYING FOREST DEVELOPMENT UNITS

4.1 The following forest development units are in effect on the Date of Submission of this FSP.

able 3:		
FDU Name	Agreement Holder	Agreement
	Canadian Forest Products Ltd.	FL A18157, FL A18165, FL A18167, FL A33801, FL A40873
	Takla Track & Timber Ltd.	FL A27823
	Takla Development Corporation	FL A62356
	Dunkley Lumber Ltd.	FL A18160
Α	Dunkley Lumber Ltd.	FL A18169
	Carrier Lumber Ltd.	FL A18158
	Conifex Inc.	FL A77955
	1040804 B.C. Ltd.	FL A93557
	Xsu-wii-ax Forest Products Ltd	FL A70349
	TanoT'enneh Limited Partnership	FL A90812
	Sasuchan Development Corporation	FL A93061
TFL30	Canadian Forest Products Ltd.	TFL 30
K1N	Tano T'enneh Limited Partnership	K1N Community Forest
N2E	Tano T'enneh General Partner Corporation	N2E First Nations Woodland License

Figure 1 shows the boundaries of all FDU's in this FSP.

Figure 1:



Woodlots, private land, Indian reserves, Lheidli T'enneh Designated Areas and any other lands with legal encumbrances which preclude harvesting by the agreement holders under their agreements, that fall within the FDU area, are not to be considered part the FDU area and may or may not be shown on the FSP maps.

- 4.3 The following areas, as indicated on the FSP content maps (1:100,000 scale), are included within the FDU's and are considered to have received the Minister's approval under the FRPA: areas referred to in section 196 (1) of the FRPA; areas referred to in section 196 (2) of the FRPA; cutting permits and road permits.
- 4.4 The maps included in this FSP show the location of the following items that were in effect on the Date of Submission:
 - (a) Ungulate winter range areas, wildlife habitat areas, fisheries sensitive watersheds, lakeshore management zones, scenic areas, L1 lakes, community watersheds, old growth management areas, areas where commercial timber harvesting is prohibited by an enactment.
 - (b) The areas subject to an Agreement Holder's cutting permit or a road permit.

5 RESULTS AND STRATEGIES

5.1 Order Establishing Landscape Biodiversity Objectives for the Prince George Timber Supply Area

5.1.1 The following definitions apply to the results and strategies in paragraph 5.1.2 in respect of the Order Establishing Landscape Biodiversity Objectives for the Prince George Timber Supply Area established under section 4 of the Forest Practices Code of BC Act:

"**ecological unit**" means the unit of measurement for old forest, interior forest and young forest patch size, as described in the Order Establishing Landscape Biodiversity Objectives for the Prince George Timber Supply Area.

"interior old forest" has the same meaning as in the Order Establishing Landscape Biodiversity Objectives for the Prince George Timber Supply Area.

"**old forest**" has the same meaning as in the Order Establishing Landscape Biodiversity Objectives for the Prince George Timber Supply Area.

"participating agreement holders" means those forest tenure agreement holders who have agreed, through the signing of a Memorandum of Understanding, to participate in collaborative management of the old forest, interior forest and young forest patch size requirements within the Prince George Timber Supply Area.

"trend" means to change or develop in a general direction.

"young forest" has the same meaning as in the Order Establishing Landscape Biodiversity Objectives for the Prince George Timber Supply Area.

- 5.1.2 The following results/strategies relate to the Order Establishing Landscape Biodiversity Objectives for the Prince George Timber Supply Area and apply only to FDU A:
- (a) subject to subparagraph (b), the agreement holders of this FSP will, along with all participating agreement holders, maintain at least the minimum percentage of old forest and interior old forest as set out in the Order Establishing Landscape Biodiversity Objectives for the Prince George Timber Supply Area measured on an annual basis, as set out in the reporting protocol contained within the Memorandum of Understanding for the Order;
- (b) If an ecological unit is deficient in old forest or interior old forest, the agreement holders of this FSP, will not apply for new cutting permits in old forest or interior old forest in that ecological unit, until
 - (i) the unit has achieved the minimum percent of old forest and interior old forest, or
 - (ii) the agency of government responsible for administering the Order Establishing Landscape Biodiversity Objectives for the Prince George Timber Supply Area has approved a recruitment strategy;
- (c) Subject to subparagraphs (d) and (e), the agreement holders of this FSP, will, along with all participating agreement holders, manage young forest toward the patch size distribution as set out in the Order Establishing Landscape Biodiversity Objectives for the Prince George Timber Supply Area, measured on a 5 year interval as set out in the reporting protocol contained within the Memorandum of Understanding for the Order.
- (d) At the end of each 5 year monitoring interval, the current interval's patch size distribution results will be compared to the previous 5 year monitoring interval's patch size distribution results and the trend will be assessed against the target patch size distributions as set out in the Order.
- (e) If a trend toward the patch size distribution has not been achieved, the agreement holders of this FSP will, along with all participating agreement holders, provide the appropriate government agency with
 - (i) a rationale for the trend away from the patch size distribution, and
 - (ii) a strategy for how the objective will be achieved in the shortest time as is practicable, with consideration of the participating agreement holders' harvesting rights.

Map Reference: Map #1 identifies the NDU zones; Maps #2 and #3 identify the merged BEC units for the PG and Fort St. James (FSJ) District, respectively.

5.2 Provincial Non-Spatial Old Growth Objective

- 5.2.1 The following results/strategies relate to the Provincial Non-Spatial Old Growth Objective established under section 4 of the Forest Practices Code of BC Act and apply to the TFL30 FDU:
- a) Maintain the target percent old forest (column f) by BEC variant and landscape unit shown in Table 5 below, in accordance with the requirements and variances set out in the Order Establishing Provincial Non-Spatial Old Growth Objectives until the Draft Old Growth Management Areas are approved by the Delegated Decision Maker (DDM) as per subparagraph (b).
- b) Draft Old Growth Management Areas will be created and maintained using the following criteria:
 - i. Seral stage (years Column e) can be as low as 140 for all Landscape Units, or
 - ii. Seral stage (years Column e) can be 120 140 if these stands can help form large contiguous areas (>500 ha) for all Landscape Units,
 - iii. Draft Old Growth Management Areas will retain areas of old forest by landscape unit (column a) and Natural Disturbance Type (column c) according to the target percentages (column f) based on the Crown Forested Landbase (CFLB) area of the TFL,
 - *iv.* Draft Old Growth Management Areas will be submitted for approval by September 30, 2017 in accordance with the *Order Establishing Provincial Non-Spatial Old Growth Objectives Provision 8,*

Landscape Unit (a)	BEO (Biodiversity Emphasis Option) (b)	N D T (c)	BEC Subzones and Variants (d)	Seral Stage (years) (e)	Target % (f)
		2	SBSwk1	Old > 250	> 9%
		3	SBSmk1	Old > 140	>11%
Averil	Low	1	ICHvk2	Old > 250	> 13%
		1	ESSFwk2	Old > 250	>19%
		2	SBSvk	Old > 250	> 9%
Seebach	Low	2	SBSwk1	Old > 250	> 9%
Seebach	LOW	1	ICHvk2	Old > 250	> 13%
		1	ESSFwk2, wc3	Old > 250	> 19%
		2	SBSvk	Old > 250	> 9 %
Woodall	Low	1	ICHvk2	Old > 250	> 13%
		1	ESSFwk2, wc3	Old > 250	> 19%

Table	5

c) Canfor agrees to hold and maintain all data in regards to the established Draft Old Growth Management Areas for TFL30 and will provide data as per request within 30 calendar days.

Map Reference: Map #4 identifies TFL30 old forest areas by BEC variant.

- 5.2.2 The following results/strategies relate to the Provincial Non-Spatial Old Growth Objective established under section 4 of the Forest Practices Code of BC Act and apply to the K1N FDU:
- (a) Maintain the target percent old forest by BEC variant and landscape unit shown in the Table 6 below, in accordance with the requirements and variances set out in the Provincial Non-Spatial Old Growth Order, except for areas already in deficit as described in subparagraph (b);

Landscape Unit	BEO (Biodiversity Emphasis Option)	N D T	BEC Subzones and Variants	Seral Stage (years)	Target %
Crooked	Intermediate	3	SBSmk1	>140 conifer >100 deciduous*	> 11%
Slender	Low	3	SBSmk1	>140 conifer >100 deciduous*	> 11%
Prince	ce Intermediate 3	3	SBSdw3	>140 conifer >100 deciduous*	> 11%
			SBSmh	>140 conifer >100 deciduous*	> 11%
Gregg	Low	3	SBSdw3	>140 conifer >100 deciduous*	>11%

Table 6:

*Seral Age for Deciduous stands. Reference: Order Establishing Old Growth Objectives, Table 3, Natural Disturbance Type Three, BWBS Biogeoclimatic Zone with deciduous prominent (leading species from VRI).

- (b) As of the date of submission of this amendment of the FSP, all units are above the targets contained in table 6. Should any units become deficient in old forest:
 - (i) no new cutting permits containing old forest will be applied for until the unit (BEC variant and landscape unit) is not in a deficient status, and
 - (ii) the balance of the old forest target percent will be made up of recruitment stands of mature forest, as per provision 6 of the Provincial Non-Spatial Old Growth Order.

Map Reference: Map #5a and #5b identify K1N old forest areas by BEC variant

5.2.3 The following results/strategies relate to the Provincial Non-Spatial Old Growth Objective established under section 4 of the Forest Practices Code of BC Act and apply to the N2E FDU:

(a) Maintain the weighted target percent old forest as shown in the Table 7 below, in accordance with the requirements and variances set out in the Provincial Non-Spatial Old Growth Order, except for areas already in deficit as described in subparagraph (b);

Tal	ole	7:

License	Landscape Unit	BEO (Biodiversity Emphasis Option)	N D T	BEC Subzones and Variants	Seral Stage (years)	Target %	Weighted Target
			1	ICH vk2	>140	> 13%	
N2E	Kenneth	Intermediate	2	SBSvk	>140	>9%	9.5%
	Willow	Low	2	SBSwk1	>140	> 9%	

(b) As of the date of submission of this amendment of the FSP, the license area is above the target contained in table 7. Should the license area become deficient in old forest:

- (i) no new cutting permits containing old forest will be applied for until the license area is not in a deficient status, and
- (ii) the balance of the old forest target percent will be made up of recruitment stands of mature forest, as per provision 6 of the Provincial Non-Spatial Old Growth Order.

Map Reference: Map #6 identifies N2E license area by BEC variant

5.3 Old Growth Management Areas (OGMA)

5.3.1 In relation to the Old Growth Management Area objectives established under Section 4 of the Forest Practices Code of BC Act, the Orders listed in Table 8 apply to the FSP and the results/strategies are the requirements of the Orders:

Table 8

Order	Date Order Takes Effect (d/m/y)
Order to Establish the Dome and Slim Landscape Units and Objectives	October 31, 2002
Order to Establish the Humbug Landscape Unit and Objectives	August 1, 2003

5.3.2 In relation to the Old Growth Management Area established under Section 93.4 of the Land Act, the result/strategy is the requirement of the Order: Land Use Objectives for the Prince George Land and Resource Management Plan Area (Ancient Forest Trail area) made known on February 3, 2009.

Map Reference: Map #7 highlights the OGMA's within the PG Forest District

5.4 Old Forest Retention in the Herrick Old Growth Reserves

- 5.4.1 Although no objective has been set under the FPC or FRPA legislation, the agreement holders of this FSP will apply the following result/strategy to the Herrick Old Growth Reserve area:
- (a) The agreement holders of this FSP will not submit a cutting permit or road permit within the Herrick Old Growth Reserves during the term of this FSP.

Map Reference: Map #8 highlights the Herrick Old Growth Reserve Area.

5.5 Objectives Set By Government for Wildlife and Biodiversity – landscape level

- 5.5.1 In relation to the objective set by government for wildlife and biodiversity at the landscape level set out in section 9 of the FPPR, the results/strategies that apply to the areas of the primary forest activity in FDU A are the same as the results/strategies set out in paragraph 5.1.2.
- 5.5.2 For the objective for wildlife and biodiversity at the landscape level that is set out in Section 9 of the FPPR, the agreement holder adopts, as a result/strategy for the following FDUs, Section 64 and 65 and consistent with 12.1 (3) of the FPPR as those sections were on the Date of Submission:

FDU	
TFL 30	
K1N	
N2E	

5.6 Objectives Set By Government for Wildlife and Biodiversity – stand level

- 5.6.1 For the purposes of section 12.5 (1) of the FPPR, in relation to the objective set by government for wildlife and biodiversity at the stand level set out in section 9.1 of the FPPR, the results/strategies that apply to areas of the primary forest activity in each FDU are:
- (a) if an agreement holder completes harvesting in one or more cutblocks during the 12 month period beginning on April 1 of any calendar year, the agreement holder will ensure that, at the end of that 12 month period, the total area covered by wildlife tree retention areas at the completion of harvesting that relate to the cutblocks is a minimum of 7% of the total area of the cutblocks, and;
- (b) if an agreement holder harvests timber in a cutblock that is greater than 15 hectares in size, the agreement holder must ensure that, at the completion of harvesting, the total amount of wildlife tree retention areas that relates to the cutblock is a minimum of 3.5% of the area of the cutblock.
- 5.6.2 For the purposes of section 12.5 (2) of the FPPR, in relation to the objective set by government for wildlife and biodiversity at the stand level set out in section 9.1 of the FPPR, the results or strategies that apply to areas of the primary forest activity in each FDU are that an agreement holder of this forest stewardship plan will not harvest timber from a wildlife tree retention area unless
- (a) the trees on the net area to be reforested of the cutblock to which the wildlife tree retention area relates have developed attributes that are consistent with a mature seral condition, or the agreement holder identifies one or more wildlife tree retention areas that provide an area or number of trees with attributes that are consistent with a mature seral condition, that is equivalent to the portion of the wildlife tree retention area from which the timber is being harvested.

5.7 Objectives Set by Government for Soils

5.7.1 For the objective for soils that is set out in Section 5 of the FPPR, the agreement holder adopts, as a result/strategy, Section 35 and 36 and consistent with 12(2) of the FPPR as those sections were on the Date of Submission.

5.8 Objectives Set By Government for Wildlife

- 5.8.1 In respect of the notice entitled "Indicators of the Amount, Distribution, and Attributes of Wildlife Habitat Required for the Survival of Species at Risk in the Prince George Forest District" (Notice), issued on December 30, 2004 in accordance with section 7 of the FPPR, the agreement holders of this FSP will participate, along with other forest tenure agreement holders within the Prince George Forest District, to ensure no harvesting or road construction will occur on:
- (a) the lesser of 1,000 ha or the amount present on the Commencement of Term, of mature timber harvesting landbase in the Prince George Forest District, that meets the distribution and attributes set out in the Notice for the Northern Caribou Ecotype for the Term of this FSP. The results/strategy that applies for all FDUs is:
 - (i) Where the habitat attributes outlined in the Notice are met within a herd distribution boundary for northern caribou as set out on the Commencement of Term, or as amended by government after that date and the agreement holders are notified of the amendment, the agreement holders will have a qualified person conduct a northern caribou wildlife habitat assessment prior to commencement of primary forest activities.
 - (ii) The wildlife habitat assessment will evaluate and develop recommendations for management of calving sites, rutting areas, connectivity, mineral licks, and antipredation areas consistent with the Notice.
 - (iii) Primary forest activities will be consistent with the northern caribou wildlife habitat assessment recommendations.
- (b) the lesser of 6980 ha or the amount present on the Commencement of Term, of mature timber harvesting landbase in the Prince George Forest District, that meets the distribution and attributes set out in the Notice for the Mountain Caribou Ecotype for the Term of this FSP. The results/strategy that applies for all FDUs is:
 - (i) Where the habitat attributes outlined in the Notice are met within a herd distribution boundary for mountain caribou as set out on the Commencement of Term, or as amended by government after that date and the agreement holders are notified of the amendment, the agreement holders will have a qualified person conduct a mountain caribou wildlife habitat assessment prior to commencement of primary forest activities.
 - (ii) The wildlife habitat assessment will evaluate and develop recommendations for management of calving sites, rutting areas, connectivity, and mineral licks.
 - (iii) Primary forest activities will be consistent with the mountain caribou wildlife habitat assessment recommendations.
- 5.8.2 In respect of the notice entitled "Indicators of the Amount, Distribution, and Attributes of Wildlife Habitat Required for the Survival of Species at Risk in the Fort St. James Forest District" (Notice) issued in December 30, 2004, in accordance with section 7 of the FPPR, the agreement holders of this FSP will participate, along with other forest tenure agreement holders within the Fort St. James portion of the Stuart Nechako Natural Resources District, to ensure no harvesting or road construction will occur on:
- (a) the lesser of 9,800 ha or the amount present on the Commencement of Term, of mature timber harvesting landbase in the Fort St. James portion of the Stuart Nechako Natural Resources District, that meets the distribution and attributes set out in the Notice for the Northern Caribou ecotype for the Term of this FSP. The results/strategy that applies for all FDUs is

- (i) Where the habitat attributes outlined in the Notice are met within a herd distribution boundary for northern caribou as set out on the Commencement of Term, or as amended by government after that date and the agreement holders are notified of the amendment, the agreement holders will have a qualified person conduct a northern caribou wildlife habitat assessment prior to commencement of primary forest activities.
- (ii) The wildlife habitat assessment will evaluate and develop recommendations for management of calving sites, rutting areas, connectivity, and mineral licks consistent with the Notice.
- (iii) Primary forest activities will be consistent with the northern caribou wildlife habitat assessment recommendations.
- 5.8.3 In respect of the notice entitled "Indicators of the Amount, Distribution, and Attributes of Wildlife Habitat Required for the Winter Survival of Ungulate Species in Fort St. James Forest District within the Prince George Timber Supply Area" (Notice), issued on December 30, 2004 with section 7 of the FPPR, the agreement holders of this FSP will participate, along with other forest tenure agreement holders within the Fort St. James portion of the Stuart Nechako Natural Resources District, to ensure no harvesting or road construction will occur on:
- (a) the lesser of 18,237 ha and the portion of the Notice accounted for under U-7-015 Northern Caribou effective December 22, 2005, of mature timber harvesting landbase in the Fort St. James portion of the Stuart Nechako Natural Resource District, that meets the distribution and attributes set out in the Notice for the Northern Caribou ecotype for the Term of this FSP. The results/strategy that applies for all FDUs is:
 - (i) Where the habitat attributes outlined in the Notice are met within a herd distribution boundary for northern caribou as set out on the Commencement of Term, or as amended by government after that date and the agreement holders are notified of the amendment, the agreement holders will have a qualified person conduct a northern caribou wildlife habitat assessment prior to commencement of primary forest activities.
 - (ii) The wildlife habitat assessment will evaluate and develop recommendations for management of high and low elevation ranges and anti predation areas consistent with the Notice.
 - (iii) Primary forest activities will be consistent with the northern caribou wildlife habitat assessment recommendations.
- 5.8.4 In respect of the notice entitled "Indicators of the Amount, Distribution, and Attributes of Wildlife Habitat Required for the Winter Survival of Ungulate Species in Fort St. James Forest District within the Prince George Timber Supply Area" (Notice), issued on December 30, 2004 with section 7 of the FPPR for Mountain Goat, the indicators included in the Notice are wholly achieved through the Order U-7-019 Mountain Goat effective June 3, 2010. The results/strategies are the requirements of the Order.
- 5.8.5 In relation to the objectives referred to in section 181 of the FRPA and section 12 of the GAR for ungulate winter range, the Orders listed in Table 11 apply to the FSP and the results/strategies are the requirements of the Orders:

Table 11:

UWR-ID	Species	Forest District	Date Order Takes Effect (d/m/y)
U-7-002	Mule Deer	Fort St. James	FPC Grandparented
U-7-003	Mountain Caribou	Fort St. James / Prince George	17/12/09
U-7-013	Mule Deer	Prince George	FPC Grandparented
U-7-015	Northern Caribou	Fort St. James	22/12/2005
U-7-019	Mountain Goat	Fort St. James	03/06/2010
U-7-026	Northern Caribou	Stuart Nechako	06/06/2016

- 5.8.6 If agreement cannot be reached with other forest tenure agreement holders as noted in 5.8.1 through 5.8.3, then the agreement holders of this FSP will ensure no harvesting or road construction will occur on a prorated share (% of operating area in the Prince George Forest District or of the Fort St. James portion of the Stuart Nechako Natural Resource District) of the amounts noted in 5.8.1 through 5.8.3.
- 5.8.7 In relation to the Wildlife Habitat Area under the Order 7-003 established through the Government Actions Regulation, results/strategies are not required.

5.9 Objectives Set By Government for Water, Fish, Wildlife, and Biodiversity within Riparian Areas

5.9.1 In relation to the objective set by government for water, fish, wildlife, and biodiversity within riparian areas set out in section 8 of the FPPR, the results/strategies that apply to the areas of primary forest activity in each FDU are, subject to paragraphs 5.9.2 and 5.9.3, the requirements of section 47 to 51 and 53 of the FPPR.

5.9.2 Despite paragraph 5.9.1, in relation to FPPR section 49, all lakes within the Stuart Nechako portion of the FDU will apply Lakeshore Management Objectives from 5.13.

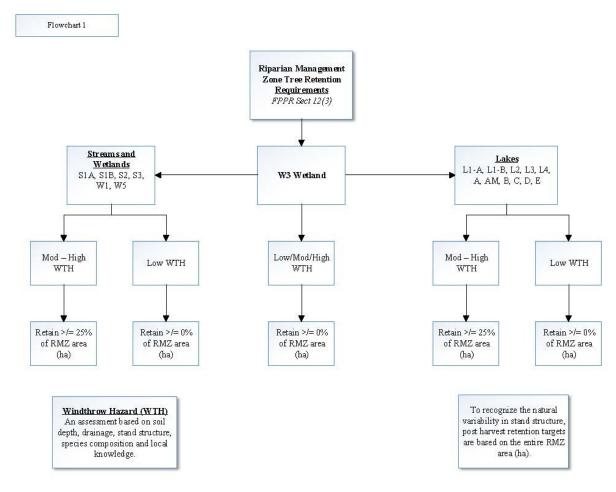
5.9.3 For the purposes of section 12.3 (6) of FPPR and to meet the requirements of 12 (3) of the FPPR for retention of trees in the riparian management zones (RMZ), the following results/strategies that apply to areas of primary forest activity within all FDUs are:

- (a) within 5 m of an S4, S5 and S6 stream, retain over the length of the stream reach, brush species, advanced regeneration, non-merchantable conifers, and non-commercial stems, except where an Agreement Holder is
 - (i) establishing stream crossings,
 - (ii) carrying out hand falling,
 - (iii) carrying out cable or aerial yarding across or adjacent to the stream
 - (iv) removing trees to address a safety concern, or
 - (v) carrying out vegetation management treatments to meet free growing requirements, and
- (b) within 10m of an S6 stream, the Agreement Holder will ensure a riparian assessment¹ is completed by a Qualified Person if the S6 stream:
 - (i) has a direct connection to a fish stream reach,
 - (ii) is within 300m slope distance in length from the point of direct connection to a fish stream reach,
 - (iii) has an average channel width of greater than 0.5m wide, and
 - (iv) is perennial.
- (c) Where a riparian assessment is completed for the purposes of 5.9.3 (b), the Agreement Holders will be consistent with the recommendations from the assessment.

¹Riparian assessment is an inventory of riparian attributes, including the vegetation composition of the RMZ, used to determine the riparian class and an evaluation of the potential for retention of trees for the purposes of 5.9.3

- (d) within 10m of an S4 stream, retain an average of not less than 15 merchantable trees on each side of the stream per 100 m, over the length of the stream reach, unless
 - (i) the trees to be retained are infested or diseased by a forest health agent that would spread if the trees were not removed,
 - (ii) within 5 m of either side of a skid crossing, or within the right-of-way of a stream crossing,

- (iii) the stream reach is located in a harvest unit that is being harvested by a cable or an aerial yarding system,
- (iv) there are an insufficient number of merchantable trees found within 10 m of the stream in which case the existing pre-harvest merchantable trees within 10m of the stream will be retained, or
- (v) the trees are removed because they are danger trees
- (e) targets set out in flowchart 1 are for stream classes S1A, S1B, S2 and S3, and all wetland and lake classes



5.10 Objectives Set by Government for Visual Quality Objectives and Objectives in respect of Scenic Areas

5.10.1 In relation to a visual quality objective the result/strategy for all identified FDU's is that a cutblock or road will be designed and harvested or built so that the post harvest altered forest landscape in which the cutblock or road is located will be consistent with the category of visually altered forest landscape (as set out in section 1.1 of the Forest Planning and Practices Regulation) applicable to the visual quality objective that was established on December 6, 2005 for Prince George Forest District, on November 2, 2005 for the Fort St James Forest District, and on November 2003 for TFL30.

5.11 Objectives Set By Government for Cultural Heritage Resources

- 5.11.1 In relation to the objective set by government for cultural heritage resources set out in the section 10 of the FPPR, the results/strategies that apply to each FDU are:
- a) before an agreement holder harvests a cutblock and/or constructs a road, the agreement holder will:
 - (i) identify the aboriginal people within the area influenced by these activities, through the use of the First Nations Consultative Areas Database (CAD) for BC, and share the results with the appropriate contact at the relevant District Office, and
 - (ii) communicate with identified aboriginal people through information sharing the area where activities are planned to occur.
 - (iii) ensure that an archaeological resource assessment¹ is conducted by a qualified person within areas that include any one or more of the following:
 - (A) contain previously identified cultural heritage resources;
 - (B) are identified as having "high potential" within an established archaeological predictive map or model for the area;
 - (C) areas for which site-specific information regarding cultural heritage resources is provided or made available to an agreement holder of this FSP prior to harvesting and/or road construction by an aboriginal people or government employee.
- b) Where an agreement holder receives site specific information concerning a cultural heritage resource that is of continuing importance to an aboriginal people the agreement holder, will:
 - (i) Make a record of the communication with the affected aboriginal people person or group.
 - (ii) Identify the location of the cultural heritage resource in question, both on a map and on the ground;
 - (iii) evaluate the direct impact of the planned development on the cultural heritage resource;
 - (iv) The agreement holder, in agreement with the aboriginal people person or group, will conserve or protect, the cultural heritage resource at the known location, considering:
 - (A) the relative value or importance of the cultural heritage resource to a traditional use by an aboriginal people;
 - (B) the relative abundance or scarcity of the cultural heritage resource;
 - (C) the historical extent of the traditional use of the cultural heritage resource, and;
 - (D) the impact on the FSP holders' government granted timber harvesting rights in conserving or protecting the cultural heritage resource,
- c) Where a previously unidentified cultural heritage resource feature is encountered during harvesting, road construction, or mechanical site preparation, operations will cease to the extent necessary to protect the feature, until an archaeological resource assessment can be carried out;
- d) All harvesting, road construction, and mechanical site preparation activities will be consistent with the recommendations given in an archaeological resource assessment referred to in subparagraph (a) and (c).
- e) Despite 5.11.1 b), where an agreement holder is unable to identify the location of the cultural resource on the ground or come to an agreement with the aboriginal people for the level of method of conservation or protection, the agreement holder will follow the management recommendations from the archaeological resource assessment of the area in question.

¹ An archaeological resource assessment means an inventory of an archaeological resource and an evaluation of the potential for adverse impacts. This assessment includes both archaeological resources and cultural heritage resources

5.12 Objectives in respect of Recreation Resources

- 5.12.1 In relation to the objectives referred to in sections 56 and 181 of the FRPA for recreation sites, recreation trails and interpretive forest sites, the results/strategies that apply to each FDU and to each agreement holder in respect of cutting permits and road permits held by the that agreement holder are
- (a) If primary forest activities are proposed within 100 m of a recreation feature (recreation site, recreation trail or interpretive forest site) identified on the FSP Content maps, the agreement holder will confirm the existence, designation and objectives of the recreation feature;
- (b) Where primary forest activities occur within 60m of the recreation feature, management strategies and implementation timelines to mitigate impacts from those activities will be undertaken by the Agreement Holder.
- (c) Agreement Holders will:
 - Ensure that recreation features are passable, accessible, and identifiable upon completion of primary forest activities, consistent with the condition prior to commencement of primary forest activities; and
 - (ii) Ensure that access to existing recreation features is available, consistent with the recreation feature objective immediately upon completion of primary forest activities.
- (d) If the agreement holder has a road permit for the only access route to a recreation site identified on the FSP maps, the agreement holder will not restrict summer access, except for temporary closures to repair or replace roads and bridges or to protect public safety during primary forest activities.
- 5.12.2 In addition to the strategies in 5.12.1, the following results/strategies relate to the Order to Establish Objectives for Tabor Mountain Trail and Associated Staging Areas and apply to overlaps between Tabor Mountain and Tabor Mountain Staging areas, FDU A and FDU N2E, and to each agreement holder in respect of cutting permits and road permits held by that agreement holder:
- (a) Ensure that recreation features are passable, accessible and identifiable upon completion of primary forest activities, as consistent with the condition prior to commencement of primary forest activities;
- (b) Ensure that access to existing recreation features is available, consistent with the feature objective immediately upon completion of primary forest activities;
- (c) Avoid building access structures over recreation trails unless no other practicable alternative exists;
- (d) Design roads and access trails to bisect established trails in perpendicular fashion where practicable.

5.13 Objectives in respect of Lakeshore Management Zone

- 5.13.1 In relation to the objectives referred to in section 181 of the FRPA for lakeshore management zone, the results/strategies for all FDU's are
- (a) L1 lakes, or portions of, with lakeshore classification areas as identified on the FSP Content Map will have lakeshore class riparian widths applied, as listed in the following table, when they are within or adjacent to the FDU's.

Lakeshore Class	Riparian Reserve Zone (RRZ)	Riparian Management Zone (RMZ)	Riparian Management Area (RMA)
А	200 m	50 m	250 m
A-M (A modified)	50 m	200 m	250 m
В	50 m	50 m	100 m
С	30 m	70 m	100 m
D	10 m	90 m	100 m
E	10 m	40 m	50 m
Great Beaver Lake*	0 m	50 m	50 m

Table 12: derived from "Lakeshore Classification: Fort St. James Forest District" (August 11, 2000)

The lakeshore of Great Beaver Lake in the Fort St. James Forest District has unique RRZ, RMZ and RMA widths due to a high windthrow hazard.

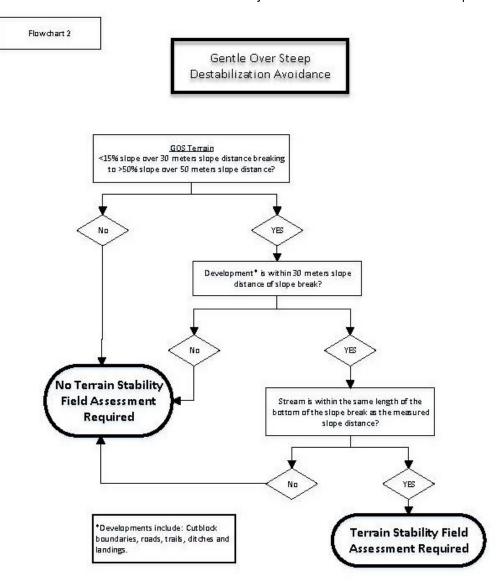
5.14 Objectives in respect of Community Watersheds - Pritchard Creek (Prince George LRMP RMZ #53)

5.14.1 In relation to the objective set by government for community watershed set out in the section 8.2 of the FPPR, the results/strategies that apply to FDU A are that the agreement holders of this FSP will not carry out any new harvesting or road building within the Pritchard Creek watershed during the term of this FSP.

5.15 Objectives in respect of Fisheries Sensitive Watershed Objectives

- 5.15.1 In relation to the objective set by government for fisheries sensitive watersheds set out in the section 8.1 of the FPPR, the notice entitled "Fisheries Sensitive Watershed Prince George Resource District" was issued in March of 2013, establishing fisheries sensitive watersheds. The following orders apply to the FDU's of this FSP:
- (a) F-7-001 Seebach Creek FSW and F-7-005 Chehischic Creek FSW, effective April 19, 2013; and
- (b) F-7-002 Framstead Creek FSW, effective April 19, 2013
- 5.15.2 In relation to 5.15.1 (a) and 5.15.1 (b), the strategies to address the objective relating to the production of fine sediment at active road crossings on fish streams, and direct tributaries to fish streams such that sediment production is kept below a moderate rating are:
- (a) For crossings to be established on new construction subject to a road permit granted to an Agreement Holder,
 - i. Prior to construction, erosion and sediment control plans identifying sediment mitigation measures to maintain a sediment production rating below moderate will be developed by the Agreement Holder.
- (b) Erosion and sediment control plans referenced in 5.15.2 (a) will be implemented by the Agreement Holder according to timelines described therein.
- (c) Based on the risk of sedimentation for each site, as determined through either the inspection of existing infrastructure or an erosion and sediment control plan developed for new construction, the Agreement Holder will determine and implement an inspection frequency for each crossing to monitor sediment production.
- (d) On existing infrastructure subject to either a road permit or a road use permit granted to an Agreement Holder that meets the definition of an active road as defined in the Orders, section 5.15.2 (c) will be applied.
- 5.15.3 In relation to the objective relating to the maintenance of fish habitat and fish movement as set out in the Orders specified in 5.15.1 (a) and 5.15.1 (b), the results/strategies that apply are the requirements of the Orders.

- 5.15.4 In relation to the objective relating to Equivalent Clearcut Area as set out in the Orders specified in 5.15.1 (a) and 5.15.1 (b), the results/strategies that apply are the requirements of the Orders.
- 5.15.5 In relation to the objective relating to the avoidance of destabilization of gentle over steep landscape features when designing, locating, developing and accessing cut blocks, the results/strategies that apply are:
- (a) set out in Flowchart 2 and applied to polygons greater than 0.1 ha in size.
- (b) When Flowchart 2 results in the requirement for a Terrain Stability Field Assessment, the Agreement Holder will complete and implement the management strategies consistent with the recommendations from the Terrain Stability Field Assessment of the area in guestion.



5.15.6 In relation to the objective relating to the maintenance of long term large woody debris as set out in the Orders specified in 5.15.1 (a) and 5.15.1 (b), the results/strategies that apply

to all new development approved as of Commencement of Term of this FSP are the requirements of the Orders.

5.15.7 Despite section 5.15.6, in reference to 90% of the riparian area remaining in an undisturbed state, where the riparian area is disturbed to a level greater than 10% prior to the Order coming into force, the previously disturbed area will not contribute to an undisturbed condition until such time as it has the attributes of an old growth forest.

5.16 Order of the Minister of Agriculture and Lands: Establishing Land Use Objectives under Section 93.4 of the Land Act for the Purposes of the Forest and Range Practices

5.16.1 In relation to the objectives referred to in section 93.4 of the Land Act for agriculture development areas (ADA's) and settlement reserve areas (SRA's), the results/strategies are the requirements of the Order Establishing Land Use Objectives under Section 93.4 of the Land Act for the Purposes of the Forest and Range Practices Act for the Fort St. James, Vanderhoof, Prince George and Mackenzie Forest Districts, effective November 23rd, 2006

6 MEASURES

6.1 Measures for Preventing the Introduction or Spread of Invasive Plants

- 6.1.1 In relation to the measures referred to in section 17 of the FPPR for preventing the introduction or spread of invasive plants, the measures for all FDU's are
- (a) Invasive Plants are those plants listed in the Invasive Plants Regulation.
- (b) On an annual basis the Agreement Holders will train staff and contractors through annual training in:
 - (i) Identifying priority invasive plants that exist or threaten to establish within the Agreement Holders' area, and;
 - (ii) Prevention mechanisms such as:
 - A. Discussion around not parking equipment in areas infested with invasive plants
 - B. Checking that soil and surfacing material used on projects are free from invasive plants
 - C. Minimizing soil disturbance (i.e. keep landings, turnarounds, etc as small as possible) or
 - D. Re-vegetate disturbed areas as soon as possible.
- (c) on an annual basis, the area of known and newly identified sites of invasive plants, and sites with a priority rating of high and extremely high risk to invasive plant establishment, as outlined in Table 13 will be identified using information gathered from provincial resources and/or Agreement Holder staff;
- (d) where the Agreement Holders staff or contractors identify new sites of priority invasive plants, within the Agreement Holders area, a record containing site location and plant species will be documented and reported to an invasive plant specialist.
- (e) within the sites in subparagraph (c), areas disturbed by the Agreement Holder through road/landing construction that have not been or are not to be reforested, within harvested cutblocks and road right-of-ways, will be re-vegetated within one year of completion of the harvest/construction to minimize seedbed available for colonization by invasive plants, and;
- (f) the seed mix used in all grass seeding activities shall meet or exceed the Common #No. 1 Forage Mixture specifications as defined by the Seeds Act.

Table 13

PRIORITY RATING	DEFINITION
Extremely High Risk	These sites are less than or equal to 0.25 ha and there is a good expectation of control. This priority also includes sites that are threatening a large neighbouring economic base, for example, seed and other high value crops.
High Risk	These sites are less than or equal to 0.5 ha and must have a reasonably good expectation of control.

6.2 Measures to Mitigate the Loss of Natural Range Barriers

- 6.2.1 In relation to the measures referred to in section 18 of the FPPR to mitigate the effect of removing or rendering ineffective natural range barriers, the measures for all FDU's are
- (a) In this section the term natural range barriers refers to a river, rockface, dense timber, or any other naturally occurring feature that stops or significantly impedes livestock movement to and from an adjacent area.
- (b) On an annual basis, the agreement holders will obtain the most recent range tenure holder information from the District range staff and update contact information and spatial datasets accordingly;
- (c) Prior to permit submission for cutblocks and/or road construction, any range tenure holder identified under (b) that holds a range tenure overlapping the proposed submission areas will be contacted by the agreement holder to communicate development plans and asked to provide input on potential impacts to natural range barriers;
- (d) Where the range tenure holder indicates that harvesting or road construction will remove or render ineffective a natural range barrier, mitigative measures and implementation timelines will be agreed upon by the range tenure holder and the agreement holder prior to permit submission.

7 STOCKING REQUIREMENTS

Legal Reference: FPPR Section 16

7.1 General Standards

Where an agreement holder of this FSP is required under the Act and regulations to establish a free growing stand in respect of timber harvesting governed by this FSP, the agreement holder, with the exception of the K1N FDU, will on all cutblocks, as per section 44(1) of the FPPR, subject to Paragraph 7.2 do so in accordance with the regeneration and free growing stocking standards in Appendices A through C. Where the agreement holder of agreement K1N is required under the Act and regulations to establish a free growing stand in respect of timber harvesting governed by this FSP, the agreement holder will on all cutblocks, as per section 44(1) of the FPPR do so in accordance with the regeneration and free growing standards in Appendix D

7.1.1 Where conifer to brush height ratios are required to be assessed at Free Growing, trees will be 125% above competing deciduous in the ESSF BEC zone and 150% above in all other BEC zones.

7.2 Variations from General Standards

Despite Paragraph 7.1, an agreement holder of this FSP may apply the following stocking standards in the following circumstances:

- 7.2.1 Regeneration delay of 4 years may be extended to 7 years where natural ingress is used to achieve regeneration standards for minimum preferred and acceptable and minimum preferred.
- 7.2.2 On blocks with greater than 20% incidence of White Pine Weevil (*Pissodes strobi*), Aspen and Birch will not be considered deleterious brush competition to spruce crop trees as long as the Height Diameter Ratio of the individual Spruce crop trees are less than 60 and free from previous IWS attack at the time the Free Growing survey is conducted.
- 7.2.3 Aspen, cottonwood, and birch as well as willow and alder within the 5 meter machine free zone of a temperature sensitive stream, S4 stream or an S6 stream, are not considered deleterious brush competition when conducting a free growing survey.
- 7.2.4 Within all mule deer UWR Units, Douglas fir is a preferred species for the purposes of the regeneration delay standards, and an approved species for the purposes of the free growing standards, despite the species listed in the applicable regeneration delay and free growing standards.
- 7.2.5 The maximum density for Lodgepole Pine leading stands in all site series is 20,000 countable coniferous stems per hectare. Lodgepole Pine stands are stands where pine is greater than or equal to 80 percent inventory. All other species and mixed stands in all site series are 10,000 countable coniferous stems per hectare.
- 7.2.6 Where the MITD is 2.0 metres the MITD may be reduced to 1.6 metres for areas where Mechanical Site Preparation occurs.
- 7.2.7 In the Standard Units identified in Appendix E, the standards listed in Appendix E shall apply, subject to variations 7.2.1 through 7.2.9
- 7.2.8 Aspen, cottonwood, and birch as well as alder, willow, and red osier dogwood within 10 metres from the boundary between natural ground and the ditchline and/or within 10 metres from the outside boundary of the Net Area to Reforest are not considered deleterious brush competition when conducting a free growing survey.
- 7.2.9 For the purposes of Regeneration Delay Standards, pine will be considered a preferred species within ESSF sites where it occurs naturally in existing stands and exceeds 20% of the gross volume per hectare pre-harvest. Pine will be considered an acceptable species on sites where it occurs naturally in existing stands and is less than 20% of the gross volume per hectare pre-harvest.

				Even A	Vgea r	egenera	Ition De	Aged Hegeneration Delay Standards	E	/en Ag	ed Free	Even Aged Free Growing Standards	g Stand	ards			
Zone Var	Site Series	ШШ ШШ	Regen Company ID	SSID#	Max Regen Delay (yrs)	Min WS P&A W	Min WSP P1 F	Preferred Spp Acceptable Spc P1 P2 P3 A1 A2 A3	A4	Target M WS W (sph) (st	Min WS Sp1 (sph)	Ht1 (m) Sp2 H (r	Ht2 (m) Sp3 Ht3 (m)	Sp4	Ht4 (m) Sp5	Ht5 (m)	Sp6 Ht6 (m)
	01/05/08/07									╞					┞	ŀ	l
ECCE mid	01 (01 105/06										-				_		
	00/00/10/10	1.6	1056914	1056914	4	200 6	600 SX E	BL PLI			_				_		
	GU/40/20/10								10		1	i	3				
2	03						-		1,	1,200 7(700 SX	0.8 PLI 1	1.6 BL 0.8	8			
ESSF wk2	01/02/04/05	1.6	1057525	1057525	4	700 6	600 SX E	BL			_						
	04	4 0	4057540	1057540		2002	POD CV D										
	01	0.1	2401001	240/001	t		5										
ESSF mv3	03/07	10	4057540	105740		ED0	ADD CV L	01				_	_				
ESSF wk1	02	2.1	0401001	0+/001	t		6										
	08/09/10																
	08/07	1.0	1057549	1057549	4	500 5	500 SX E	BL									
ESSF wk2	90											ā	ē				
	02/03										Ye me	0.0	I.Z BL U.D	0			
	SU U																
	ONIDE	1.0	1057550	1057550	4	500 4	400 SX F	PLI BL									
ESSF mv3	01/08																
L	outro outro	40	1057500	1057500		ED0	100	ī									
	20	0.1		970/cn1 =	4	I	_	BL		+		-			+	-	I
ICH VK2	01/04				8		Ē										
	01/02	1.6	105/551	105/501	4	00/	600 PDI 2	SX CW PLI LW	5					2			
	03/04								-	1,200 //	/00 FDI 1.4	ŝ	1.0 CW 1.0	Ч	2.0 BL	1.0 1	LW 2.0
	03	1.6	1057552	1057552	4	700 6	600 FDI	Ы	LW								
	05	1.6	1057555	1057555	4			PLI BL CW					_				
ICH VK2	02	1.0	1057559	1057559	4		_	PLI SX CW	LW								
	02	1.0	1057561	1057561	4		400 PLI	SX							_		
	08/06	1.0	1057562	1057562	4		SX	CW PLI BL	1,	1,000 50	500 FDI 0	0.8 SX 0	0.8 CW 0.8	8 PLI 1.4	4 BL	0.8 LW	N 1.4
ICH wk3	20	1.0	1057564	1057564	4	500 4	400 SX	PLI BL CW									
	06										-					•••	
	60	1.0	1057565	1057565	4	200 1	100 PLI	BL CW	Ľ	500 003	I I DI	1 A SY 0	0 BI 08	as	NO BU	au	
	07	1.0	1057568	1057566	4		00 PLI		1		-	Ś	5	3		0.2	
SBPS dc	6	2.0	1057567	1057567	4	700 6	600 PLI 8	SX SB	10		Z	100	ç				
	04						-+	- 1		1, 005,1	IN PLI	1.4 SX U	0.8 35 0.8	20			
	03	2.0	1057570	1057570	4	700 6	600 PLI	SX SB									
SBPS dc	05	10	1057571	1057571	V	500 4	400 DI I S	SY SR									
	06	2		10 100	-			3		1 000 50	FUD DI	10 SX 0	A SR OR	~			
SBPS dc	08	1.0	1057574	1057574	4	500 4	400 SX	PL SB			-	5	3				
	02	1.0	1057576	1057576	4		DO PLI										
SBPS dc	07	10	1057577	1057577	V	1 000	1 DI DI 1	SY SR		10 1007	VOL DI 10 CV	O VS O	0.0 00 0.0	0		-	

APPENDIX A: REGENERATION AND FREE GROWING STOCKING STANDARDS EVEN AGED STANDARDS

				Even /	Aged F	edene	ratio	Even Aged Regeneration Delay Standards	andard	5	Even	Aded	Free	Grow	Even Aged Free Growing Standards	andar	sp		
					May	,		Proferred Son		Accentable Spn				L		Γ			30
Zone	Var	Site Series MITD (m)	Begen Company ID	SSID #	Max Regen Delay (yrs)	Min WS P&A	Min WS P	P1 P2 P3	A1 A2	8	Target WS (sph)	Min WS (sph)	Sp1 Ht1 (m)	Sp2	Ht2 (m) Sp3	H13 (m)	Sp4 Ht4 (m)	Sp5	Ht5 Sp6 Ht6 (m)
SBS	hm	04/07/08 2.0	1057145	105/145	4	700	600	FDI SX	BL LW								-		
SBS	mk1	04																	100
SBS	wk1	03	1057148	1057146	-	200	009		CV IMI	-									
	SWD			041/001	t	301				~									245
S BS S BS S BS	wk3	88																	400.000
SBS	dw2	03/04 2.0	1057147	1057147	4	700	700	PLI FDI	LW			140							1200
SBS	hm	01/05/06			2.0						1 200	200	DI 20	SY O	10 EDI	1 1	RI 10	I NN	00
SBS	dw3	08									2016								2
SBS	mk1	01/05/07																	- 28
SBS	WM	01/04/06/08	1057148	1057148	۲	200	700	PI I SX EDI	1 MA										100
SBS	wk1				•	~		5											1000
SBS	dw2	01/05/06																	
SBS	dw3	01/06																	2012/12
SBS	dk	01/04/05/06																	100
SBS	dw2	08/09 2.0	1057149	1057149	4	700	600	PLI SX FDI	BL LW	~									100
SBS	dw3	07															1.1		
SBS	mk1																		
SBS	wm	05/07 2.0	1057151	1057151	4	200	600	PLI SX	ВГ						_				
SBS	wk1	06/07/08																	
SBS	wk3	01/04/06/07																	
SBS	dk	03																	
SBS	dw2	07 2.0	1057152	1057152	4	200	600	Ы	SS SS	m									_
SBS	wk1	12					-+	- 1			1,200	200	PLI 2.0	Š	1.0 BL	1:0	SB 1.0	-	
SBS	dk	08 2.0	1057153	1057153	4	700	700	PLI SX								_			
SBS	dw3																		
SBS SBS	mk1	02/03 2.0	105/154	105/154	4	200	600	Ы	X										
000 000	ALC: Y	02					t				-								
	CWD		1067466	4067466		002	000		20										-
SBS SBS	wk3	05 2.0		661 /001	+	8			б										
SBS	mc2	01/03/04/05/06/08/09	1017171	1017117		OOL	000	20	ā			L		ļ		ľ		 	
SBS	mc3	01/07 2:0		101 1001	4	m ,			d		000 1	2002	DIL	00		00	CD 00		
SBS	mc3	04 2.0	1057158	1057158	4	700	600	PLI SX	ß		1 2 2 2								
SBS	mc3	02/03/05/06 2.0	1057159	1057159	4	700	600	PLI	XS										_
SBS	vk	01/03/04 1.6	1057160	1057160	4	200	600	FDI SX	PLI BL	TW -	1,200	700	PLI 2.0	XS 0	1.0 FDI	1.4	BL 1.0	0 LW 2	0.
SBS	vk	05/07 1.6	1057161	1057161	4	700	600	SX	PLI BL		1,200	700	PLI 2.0		1.0 BL	1.0	1.11		
SBS	hm	03 1.0	1057162	1057162	4	500	400	PLI FDI SX	BL LW	>									
SBS	dw3	02 1.0	1057163	1057163	4	500	400	PI FDI	XX										
SBS	мш							_ I			1.000	500	PI 14	ED	1 0 SX	0.8	BI 0.8	M	1.4
SBS	wk1	02 1.0	1057164	1057164	4	500	400	PLI FDI	SX SX	LW.									
SBS SBS	dw2 mh	02 1.0	1057165	105/165	4	500	500	PLI FDI	LW	~									
200		75					1									1			

A3 A4 Sp A3 A4 A3 A4 A4 A5 A4 A5 A5 A4 A5 A5 A5 A5 A5 A5 A5 A5 A5 A5 A5 A5 A5				-		Even A	ged R	edene	ratior	Even Aged Regeneration Delay Standards	andards	Eve	n Age	d Fre	e Gro	wing	Stan	Even Aged Free Growing Standards			
Site Satisation Tite Satis	3	1					Max	Min		Preferred Spp		Tara	Min No			1					
040 10 100	Zone	Var			legen Company ID	SSID #	Regen Delay (yrs)			P2	A1 A2 A3	(spt			(m) S	p2 Ht2 (m)	Sp3	Ht3 Sp4 (m)	(m) H4	Ht5 (m)	Sp6
Mode 00 0	SBS	dw2	10	┝								┡									
m(i 00 10 105/137 105/137 105/137 105/137 105/137 105/137 105/137 105/137 105/137 105/137 105/137 105/137 105/137 105/137 105/137 105/137 105/137 105/137 105/132 105/132 105/132 105/132 105/132 105/132 105/132 105/132 105/132 105/132 105/132 105/132 105/132 105/132 105/132 105/132 105/132 105/132 105/132 100 100 100 101 105/132 100 100 101<	SBS	dw3	60																		
	SBS	mkt		0	1057137	1057137		EOD			ā										
w(x) 00010 N(x) 00010 N(x) 0001 N(x) 000 N(x) <	SBS	wm		<u>.</u>		1011001	+	3			5										
with 08 100 101 11 X 0.0 PLI 1.4 XX 0.0 PLI XX PLI XX 0.0 PLI XX PLI XX 0.0 PLI XX PLI XX DLI PLI ZX DLI ZX DLI ZX DLI ZX DLI	SBS	WK1	09/10																		
	SBS	wk3	08											_							
(k) (0) <t< td=""><td>SBS</td><td>dk</td><td></td><td>0</td><td>1057141</td><td>1057141</td><td></td><td>EOD</td><td></td><td></td><td></td><td>1,00</td><td>-</td><td></td><td></td><td></td><td>В</td><td>0.8</td><td></td><td></td><td></td></t<>	SBS	dk		0	1057141	1057141		EOD				1,00	-				В	0.8			
WF 00 10 1057142 (657142) 657142 6 00 PL SX PL	SBS	dk		N-1	141 (001	1+1 /001	+	200													
with 02 mode 10 1057143 1657143 4 500 400 5X PL BL M N	SBS	VK		0	1057142	1057142	4	500		I K											
W 10 10 105 10 105 10 105 10 105 10 105 10 105 10 105 10 105 10 105 10 105 10 105 10 105 10 105 10 105 10 105 10 105 10 105 10 105 10 <td>SBS</td> <td>wk3</td> <td></td> <td>×.</td> <td></td> <td>71. 000</td> <td></td> <td>200</td> <td></td> <td>1</td> <td></td>	SBS	wk3		×.		71. 000		200		1											
$ \begin{array}{c c c c c c c c c c c c c c c c c c c $	SBS	VK		0	1057142	1057143		500		X	ā										
vk 06 10 105/144 15/144 4 500 400 5X PL BL A A A mc2 011 10 105/186 105/186 4 500 400 PLI 5X BL 0.6 89 mc2 07 10 105/186 165/186 4 500 400 PLI 5X BL 0.6 89 89 mc2 07 10 105/189 105/189 105/189 4 500 401 84 90 91 1.2 87 0.6 81 0.6 89 89 89 89 89 89 89 86 84 86 84 86 84 86 84 86 84 86 88 88 88 88 88 86 88 86 88 86 86 86 86 86 86 86 86 88 86 86	SBS	hm		<u>.</u>	C+1 (CA1	C+1 (CA)	+	3		VO.	2										
$ \begin{array}{cccccccccccccccccccccccccccccccccccc$	SBS	vk		1.0		1057144	4	500		XS											
$ \begin{array}{c ccccccccccccccccccccccccccccccccccc$	SBS	mc2		0	1057186	1057186		500													
$ \begin{array}{cccccccccccccccccccccccccccccccccccc$	SBS	mc3					•	2000			3	1 00	_				ā	_			
$ \begin{array}{cccccccccccccccccccccccccccccccccccc$	SBS	mc2		1.0	1057187	1057187	4	500			SB	1 , 1, 1, 1, 1, 1, 1, 1, 1, 1, 1, 1, 1, 1,		_			Ы	_			
dk 00 10 1057189 1057189 1057189 1057189 10 11 SB 0.8 SB 0.8 <td>SBS</td> <td>mc2</td> <td></td> <td>1.0</td> <td>1057188</td> <td>1057188</td> <td>4</td> <td>500</td> <td></td> <td>J.I.</td> <td></td> <td>Γ</td> <td></td> <td></td> <td></td> <td></td> <td></td> <td></td> <td></td> <td></td> <td>-510</td>	SBS	mc2		1.0	1057188	1057188	4	500		J.I.		Γ									-510
$ \begin{array}{cccccccccccccccccccccccccccccccccccc$	SBS	Ąþ		1.0	1057189	1057189	4	200		۲I	SB										
$ \begin{array}{cccccccccccccccccccccccccccccccccccc$	SBS	dw2	11																		
dk 10 10 1057190 1057190 1057190 1057190 1057190 1057190 1057190 100 PLI SB G0 PLI IA SX 0.8 SB 0.8 mk1 10 10 10 1057191 4 200 101 SX 200 PLI 14 SX 0.8 SB 0.8 wk1 11 10 1057191 4 200 100 SX PLI SB 0.8 10 12 SX 0.8 0.8 0.6 mc3 12 10 1057192 4 200 101 SX PLI SB 400 200 PLI 12 SX 0.6 SB 0.6 mc3 12 10 1057192 4 200 101 SX PLI SX 0.8 0.6 PLI 12 SX 0.6 SB 0.6 SB 0.8 0.6 SB	SBS	wm	10																		
dw3 10	SBS	dk		0	1057100	1057190		000			SD	AOK.	-	_	1 1		00	00			
mkt 10 wkr 11 wkr 08 10 1057191 1057191 4 200 00 5X PLI<58	SBS	dw3		<u>.</u>	061 /001	Del ren	t				00	40			t.		0	0.0			
wk1 11 10 1057191 1057191 4 200 100 SX PLI <sb< th=""> A A A B A A B A B B A B<</sb<>	SBS	mkt	10																		
vk 08 1.0 1057191 1057191 4 200 100 XX PLI SB 0 PLI 2 0 PLI SB 0 PLI 12 SX 06 PLI 2 0 PLI SB 0 PLI 12 SX 06 SB 0.6 mc3 12 10 1057192 4 200 10 PLI SX SB 0.6 SB <	SBS	WK1	11						-												
mc3 09 10 1057192 1057192 1057192 1057192 1057192 1057192 1057193 1051114 11<14 114 114 1051114 1051114 1051114 1051114 1051114 1051114 1051114 1051114 1051114 1051114 1051114 <	SBS	VK		1.0		1057191	4	200		SX				_							
mc2 12 12 10 1057193 1057193 14 200 100 SX PLI BL SB 400 0 PLI 14 SY 0.8 BL 0.8 SB	SBS	mc3		0	1057192	1057192	V	ouc			B	ADY			01		ď	J.G.			
: vk 51 1.0 1057133 1.057133 1.4 200 100 SX PLI BL SB 1.40 1.0 FUL 1.4 SX 0.8 BL 0.8 SB	SBS	mc2		>.	1001	301.0001	+	200				÷			4		3				
	SBS	vk	51 1.	1.0	1057193	1057193	4	200		XS	BL	40(1.4 S		ВГ	0.8 SB			0,000

APPENDIX B:REGENERATION AND FREE GROWING STOCKING STANDARDS UNEVEN AGED STANDARDS

(m) SP4 (m) SP6 (m)
PLI HW CW SX Sb Sc SX Sb SC PLI SX BL PLI SK SL PLI BL CW PLI BL CW SX SB SCW PLI HW </td
FDI PLI HW FDI PLI HW FDI 4 PLI20 HW FDI PLI HW HW FDI PLI N Sh FDI PLI N Sh FDI PLI N Sh FDI PLI Sh Sh SX PLI HW </td
400 500 500 500 500 500 500 500 500 700 700 500 700 500
The second se
The second se
Fb 4 1200 700 FD1.4 2 800 400 FD1 3 1000 600 700 FD1.4 4 1 200 700 FD1.4 2 800 400 FD1 FD1 2 800 400 FD1 FD1 3 1000 600 700 FD1.4 4 1 800 400 FD1 3 1000 600 FD1.4 FD1 4 1 600 300 FD1 3 1000 600 FD1.4 FD1 4 1200 700 FD1 FD1 3 1000 600 300 FD1 FD1 4 1200 700 FD1 FD1 FD1 3 1000 500 FD1 FD1 FD1 4 1000 500 FD1 FD1 FD1
Fb C 800 300 FDI FUI 3 1000 500 FDI FUI FUI 4 1200 500 FDI FUI SX 3 1000 500 FDI FUI SX 4 1200 500 FDI FUI SX 3 1000 500 FDI SX FUI SX 4 1200 500 FDI SX FUI SX 3 1000 500 FDI FUI SX FUI SX 4 1200 500 FDI FUI SX FUI FUI 3 1000 500 SX FUI FUI FUI 4 1200 700 FDI FUI FUI FUI 3 1000 500 SX FUI FUI FUI 4 1200 500 FDI FUI FUI
Home 3 1000 500 FDI PLI HW 4 1200 700 FDI 4 PL20 HW 10 2 800 300 FDI FL SX Sb Sb 3 1000 500 PLI SX Sb Sb Sb 4 1200 500 PLI SX Sb Sb Sb 1 600 300 400 FDI PLI SX Sb 3 1000 500 FDI PLI SX Sb 1 600 300 SX PLI SX Sb 1 600 300 SX PLI SX PLI 2 800 400 SX PLI BL PLI 3 1000 500 SX PLI HW PLI 3 1000 500 SX PLI PLI PLI
At 1200 700 FDI1.4 PLI2.0 HW 10 1 800 300 FDI SX Sb 2 800 300 FDI SX Sb 3 1000 500 FDI SX Sb 4 1200 700 FDI FDI SV10 Sb10 1 600 300 FDI PLI SX Sb 2 800 400 FDI PLI SX Sb 3 1000 500 FDI PLI SX Sb 4 1200 700 FDI PLI SX Sb 3 1000 500 SX PLI BL PL 4 1000 500 SX PLI BL PL 3 1000 500 SX PLI PL PL 4 1000 500 SX PL PL PL
1 600 300 PU SX S5 3 1000 500 PU SX S5 4 1200 700 PU SX S5 2 800 500 PU SX S5 2 800 400 FD1 PU SX S5 3 1000 500 FD1 PU SX S5 4 1200 700 FD1.4 PU.2.0 SX10 S10 3 1000 500 SX PU BL SX 3 1000 500 SX10 PU BL PU 4 1200 700 FD1 PU HW PU 3 1000 500 SX10 PU HW PU 4 1000 500 SX10 PU HW PU 3 800 400 SX10 PU HW PU PU
At FIO FIO FIO FIO SX SB 1 1200 500 FU1 SX SB FU 1 600 300 FU1 SX SB FU 2 1000 500 FU1 SY SB FU 2 1000 500 FU1 PL1 SX BL 3 1000 500 FU1 PL1 SX BL 3 1000 500 SX PL1 BL CW 3 1000 500 SX PL1 BL CW 3 1000 500 SX PL1 BL CW 4 1200 700 SX PL1 HW CW 3 1000 500 SX PL1 HW CW 4 1000 500 SX PL1 HW CW 4 1000 500 SX
At FOO
1 600 300 FDI PLI SX BL At Ep At At At At At At
2 800 400 FDI PLI SX BL At Ep At 3 1000 500 FDI PLI SX BL At Ep At 4 1200 700 FDI.4 PLI.20 SX1.0 BL1.0 At2.0 Ep At 1 600 300 SX PLI BL At C At Ep At 2 800 400 SX PLI BL At C<
3 1000 500 FDI PLI SX BL At Ep 4 1200 700 FDI.14 PLI2.0 SX1.0 BL1.0 At2.0 Ep2.0 1 600 300 SX PLI BL At At2.0 Ep2.0 2 800 400 SX PLI BL At At2.0 Ep2.0 3 1000 500 SX PLI BL At At At 4 1000 500 SX10 PLI3 BL At At At 3 1000 500 FDI PLI HW CW BL SX At 4 1000 500 FDI 1.0 PLI 4 HW BL SX At 1 400 200 CW SX PLI HW BL At 3 800 300 CW SX PLI HW BL<
At 1200 700 FD11.4 PL12.0 SX10 BL10 At2.0 EP2.0 1 600 300 XX PL1 BL At2.0 EP2.0 At2.0 EP2.0 At2.0 FP2.0 FP2.0 At2.0 FP2.0 At2.0 FP2.0 At2.0 FP2.0 FP
1 600 300 SX PLI BL PL P
At Epol ato
Ad Ep SX PLI BL Add BL 1 1000 500 SX10 PLI2.0 BL SX10 PLI2.0 BL SX10 2 600 300 FDI PLI HW CW BL SX 3 800 400 FDI PLI HW CW BL SX 1 400 500 FDI PLI HW CW BL SX 2 800 400 FU PLI HW SX BL SX Add 3 800 400 CW SX PLI HW BL Add 3 800 400 SX PLI HW BL Add 4 1000 500 CW SX PLI HW BL Add 3 800 400 SX SX PLI HW BL Add 3
Add Ep 200 200 PDI FLL EPL CW BL SX 2 600 300 FDI PLI HW CW BL SX 3 1000 500 FDI PLI HW CW BL SX 4 1000 500 FDI PLI HW CW BL SX 3 1000 500 FDI PLI HW SX BL SX 3 800 300 CW SX PLI HW BL Add 3 800 400 CW SX PLI HW BL Add 4 1000 500 CW SX PLI HW BL Add 1 400 200 CW SX PLI HW BL Add 3 800 300 CW SX PLI HW BL Add
At Epsile FDI PLI HW CW BL SX 1 1000 400 FDI PLI HW CW BL SX 1 1000 600 FDI PLI HW CW BL SX 1 400 200 FDI PLI HW0 BL SX 0.8 2 600 300 CW SX PLI HW BL Add 3 2 600 300 CW SX PLI HW BL Add 1 400 500 CW0 SX SV 10 HW 0.8 BL0.8 Add 2 600 300 CW SX PLI HW 0.8 BL0.8 Add 3 800 400 SX PLI HW BL Add 3 800 400 CW SX PLI HW BL Add 3 800
At Ep PLI HW CW BL SX 1 1000 500 FDI PLI HW 08 CW08 BL08 SX08 1 1000 500 200 CW SX PLI HW BL At 2 600 300 CW SX PLI HW BL At 3 800 400 CW SX PLI HW BL At 1 400 500 CW SX PLI HW BL At 2 800 400 CW SX PLI HW BL At 3 800 200 CW SX PLI HW BL At 3 800 400 CW SX PLI HW BL At
At 1000 500 FDI:1.0 PLI:1.4 HW 0.8 CW 0.8 BL 0.8 SX 0.8 1 400 200 CW SX PLI HW BL Add 2 800 200 CW SX PLI HW BL Add 3 800 400 CW SX PLI HW BL Add 4 1000 500 CW SX PLI HW BL Add 2 800 400 CW SX PLI HW BL Add 4 1000 500 CW SX PLI HW BL Add 2 800 300 CW SX PLI HW BL Add 3 800 400 CW SX PLI HW BL Add
1 400 200 CW SX PLI HW BL Act 2 600 300 CW SX PLI HW BL Act 3 800 300 CW SX PLI HW BL Act 4 1000 500 CW SX PLI HW BL Act 1 400 500 CW SX PLI HW BL Act 2 800 300 CW SX PLI HW BL Ati 3 800 400 CW SX PLI HW BL Ati
2 600 300 CW SX PLI HW BL Act 3 800 400 CW SX PLI HW BL Act 4 1000 500 CW 0.8 SX.08 PLI:14 HW 0.8 BL.0.8 Act 1 4 000 200 CW 0.8 SX PLI HW BL Att 2 600 200 CW SX PLI HW BL Att 3 800 400 CW SX PLI HW BL Att
3 800 400 CW SX PLI HW BL Act 4 1000 500 CW 08 SX08 PLI 14 HW 08 BL08 Act 14 1 400 200 CW SX PLI HW BL At 2 400 200 CW SX PLI HW BL At 3 800 400 CW SX PLI HW BL At
4 1000 500 CW 0.8 SX08 PLI 14 HW 0.8 BL 0.8 Act 14 1 400 200 CW SX PLI HW 0.8 BL 0.8 Act 14 2 800 300 CW SX PLI HW BL At 3 800 400 CW SX PLI HW BL At
Act Ep 2 800 200 CW SX PLI HW BL At At 2 800 300 CW SX PLI HW BL At 3 800 400 CW SX PLI HW BL At At At 3 800 400 CW SX PLI HW BL At At 3 800 400 CW SX PLI HW BL At 3 800 400 CW SX PLI HW AT 3 800 400 CW SX
Act Ep 2 600 300 CW SX PLI HW BL At 3 800 400 CW SX PLI HW BL At
Adt Ep 3 800 400 CW SX PLI HW BL At

	Sp8 Ht8 (m)											
	Sp7 Ht7 S		E E E									
ds	(m) Hts		Act Act Act Act 1 4									
tandar	Sp5 Ht5 (m)		At At At At 14									
wing S	Sp4 Ht4 S (m) S	PW PW PW PW 1.4	BL BL BL			BL BL 1.0	BL BL BL BL	SB SB SB 1.0	SB SB SB 1.0	SB SB SB 1.0	BL BL BL BL 0.8	
Un-even Aged Free Growing Standards	3 Ht3 (m) S ₁	PLI PLI PLI PLI FLI	SX SX SX08		BL BL BL 0.6	++++	FDI FDI FDI FDI FDI FDI FDI	+ + + + + + + + + + + + + + + + + + +	BL BL BL 1.0	BL BL BL 1.0	SX SX SX 0.8	<u>ಹ</u> ಷ ಹ
ded Fr	Ht2 (m) Sp3	LW LW W 1.4 P		- I w	++++				SX SX SX 1.0 E	SX SX SX 1.0 E		X X X
even A	Ht1 Sp2 (m)				SX SX SX SX SX SX SX SX SX SX SX	++++				0		
'n	Min WS Sp1 (sph)	200 FDI 300 FDI 400 FDI 500 FDI		300 S 300 S 500 S 700 SX			300 PI 500 PI 700 PLI		300 PLI 400 PLI 500 PLI 700 PLI2			
	Target N WS M (sph) (sp	400 21 600 31 800 41 1000 51		800 34 800 44 1200 54		++++						
	Layer (+ 0 ∞ 4								− 0 ∞ 4		- 0 0
	р А4 А5 А6 А7											
	Acceptable Spp A1 A2 A3	Md	At Act Ep			XS		Б	SX SB	sx	SX BL	뮵
ay Standards	Preferred Spp P1 P2 P3 P4	FDI LW PLI	FDI PLI SX BL	SX PLI BL	sx pli bl	PLI FDI	PLI SX FDI	PLI SX	PLI	PLI SB	PLI FDI	PLI SX
ion Del	Max Regen Delay (yrs)	4	4	4	4	4	4	4	4	4	4	4
enerat	(m)	000										
0		00 00 1.6 00 1.6			00 1.6 00 1.6 00 1.6	++++		++++		50000000000000000000000000000000000000		
ed Re	Vin Min NS P 28.A WS P	200 250 300 400	200 250 300 400	250 300 600	200 250 300 400	250 200 400 600	300 300 500 700	250 300 600 600	250 300 400 600	250 300 400 600	200 250 300 400	250 250 300
ven Aged Re	Target Min Min Min WS WS (sph) P&A		200 200 300 250 400 300 501 400		200 200 300 250 400 300 500 400	300 250 400 300 500 400 700 600	300 300 400 400 500 500 700 700	300 250 400 300 500 400 700 600	300 250 400 300 500 400 700 600	300 250 400 300 500 400 700 600	200 200 300 250 400 300 500 400	200 200 300 250 400 300
Un-even Aged Re	Min WS P	200 200 300 250 400 300 500 400	400 200 200 600 300 250 800 400 300 1000 500 400	600 300 250 800 400 300 1000 500 400 1200 700 600	400 200 200 600 300 250 800 400 300 1000 500 400	600 300 250 800 400 300 1000 500 400 1200 700 600	600 300 300 800 400 400 1000 500 500 1200 700 700	600 300 250 800 400 300 1000 500 400 1200 700 600	600 300 250 800 400 300 1000 500 400 1200 700 600	300 250 400 300 500 400 700 600	200 200 300 250 400 300 500 400	200 200 300 250 400 300
Un-even Aged Re	SSID Layer WS WS WS P&A	400 203 200 600 303 250 800 403 300 1003 503 400	400 200 200 600 300 250 800 400 300 1000 500 400	600 300 250 800 400 300 1000 500 400 1200 700 600	400 200 200 600 300 250 800 400 300 1000 500 400	600 303 250 800 403 300 1000 503 400 1200 703 600	600 303 300 800 403 400 1000 503 500 1200 703 700	600 303 250 800 403 300 1000 503 400 1200 703 600	600 303 250 800 403 300 1000 503 400 1203 703 600	600 300 250 800 400 300 1000 500 400 1200 700 600	400 200 200 600 300 250 800 400 300 1000 500 400	400 200 200 600 300 250 800 400 300
Un-even Aged Re		1 400 200 200 2 600 300 250 3 800 400 300 4 1000 500 400	1 400 200 200 2 600 300 250 3 800 400 300 4 1000 500 400	1 600 300 250 2 800 400 300 3 1000 500 400 4 1200 700 600	1 400 200 200 2 600 300 250 3 800 400 300 4 1000 500 400	1 600 300 250 2 800 400 300 3 1000 500 400 4 1200 700 600	1 600 300 300 2 800 400 400 3 1000 500 500 4 1200 700 700	1 600 300 250 2 800 400 300 3 1000 500 400 4 1200 700 600	1 600 300 250 2 800 400 300 3 1000 500 400 4 1200 700 600	1 600 300 250 2 800 400 300 3 1000 500 400 4 1200 700 600	1 400 200 200 2 600 300 250 3 800 400 300 4 1000 500 400	1 400 200 200 2 600 300 250 3 800 400 300
Un-even Aged Re	Regen Company SSID L ID	1057654 1057654 3 800 300 250 3 800 300 250 3 800 400 300	1057672 2 600 200 260 1057672 2 600 300 250 3 800 400 300 4 1000 500 400	1057737 1057737 1057737 1057737 1057737 1050700 1050700 1050700 1050700 1050700 1050700 1050700 1050700 1050700	1057743 1057743 2 00 20 20 250 250 250 250 250 250 250	1057750 2 800 300 250 1057750 2 800 400 300 400 300 400 300 400 300 400 300 400 300 400 4	1057752 1 600 300 300 300 1057752 2 800 400 500 500 500 500 500 500 500 500 5	1057753 100 250 250 1057753 270 250 1057753 270 250 100 250 100 100 100 100 100 100 100 100 100 1	1057754 100 200 250 250 1057754 2 800 400 300 400 300 1057754 3 1000 500 400 400 400 10575 10555 105555 105555 105555 10555555 10555555 10555555 10555555 10555555 10555555 10555555 10555555 10555555 10555555 10555555 1055555555	1 600 300 250 1057755 2 800 400 300 3 1000 500 400 3 1000 700 600	1 400 200 200 1057756 2 600 300 250 3 800 400 300 400 4 1000 500 400 400	1 400 200 200 2 600 300 250 3 800 400 300
Un-even Aged Re	ssiD L	1057664 1057684 1057684 1057684 1057684 1057684 1057684 1057684 1057684 1057684 105 1050 1050 1050 1050 1050 1050 1050	1057672 1057672 1057672 1057672 1057672 1057672 200 200 200 200 200 200 200 200 200 2	1057737 1057737 1057737 1057737 1057737 1057737 1057737 1057737 1050700 400 400 400 400 400 400 400 400 400	mm1 02 1057743 1057743 20 200 200 200 mm1 03 1057743 2 600 300 250 400 300 400 300 400 300 400 300 400 40	1057750 1057750 1057750 1000 200 200 200 300 200 300 400 300 300 400 300 400 300 400 30 400 30 400 30 400 500 400 500 400 500 500 500 500 50	1057752 1 600 300 300 400 400 400 400 400 400 400 400 400 400 400 400 400 400 400 400 400 400 400 500 400 </th <th>1057753 1 600 300 250 300 300 300 400 300 400<!--</th--><th>1057754 1057754 2 800 300 300 300 300 4</th><th>1057755 1057755 2 800 300 250 400 300 400 6</th><th>1057756 1 400 200 200 200 250 260 300 250 300 250 300<!--</th--><th>1057757 1057757 1067757 200</th></th></th>	1057753 1 600 300 250 300 300 300 400 300 400 </th <th>1057754 1057754 2 800 300 300 300 300 4</th> <th>1057755 1057755 2 800 300 250 400 300 400 6</th> <th>1057756 1 400 200 200 200 250 260 300 250 300 250 300<!--</th--><th>1057757 1057757 1067757 200</th></th>	1057754 1057754 2 800 300 300 300 300 4	1057755 1057755 2 800 300 250 400 300 400 6	1057756 1 400 200 200 200 250 260 300 250 300 250 300 </th <th>1057757 1057757 1067757 200</th>	1057757 1057757 1067757 200

	~				_					
	Ě	p8 (m)								
	14 14	(m) Sp8	-							
		Sp7								
ls	Ŧ	(m) Sp6 (m) Sp7								
Idaro	ž	(m) S	-						-	_
Star		(m) Sp5								
ving	L#4	4 (m)								
Grov	113	(m) Sp4	-		-	8				8
Un-even Aged Free Growing Standards		Sp3 (I	В	Ы	ᆸ	BL 0.8	SB	ß	SB	SB 0.8
ged	нı	(m)	×	SX	SX	SX 0.8	SX	×	SX	SX 0.8
en Ag		Sp2	S	S	S	SX	s	S	s	
n-eve	Ŧ	E)	PLI	ЫЦ	PLI	PLI 1.4	Ы	ЪΠ	ЫЦ	PLI 1.4
S		rS Sp1 bh)	00	00	400	500 P	100	125		70 F
		(kds) (isph)	0 200	300			_		150	200
	Targ	(hqs)	400	009	800	1000	200	300	300	400
		Layer	1	2	e	4	1	2	3	4
		A7								
		A5 A6								
		A4 At								
	le Spp	A3 A								
	Acceptable Spp	A2		ā	5					
	Ac	A1		X	ś			a v)	
s		4								
dard	a	P3 P4								
Stan	erred Spp	P2						XU	5	
elay	Preferr	P1		ā	j			ā	ī	
on D	Max Renen	Delay F (yrs)		Y	ŀ			Y	ŀ.	
eration	UTD I	(m)		1.0	1.0	1.0		1.0	1.0	1.0
egen	Min	WS P (m)	200	250	300	400	200	250	300	400
ed Re	Ain	WS P&A	200	300	400	500		300	400	001
n Age	jet N	WS WS (sph) P.	0		-		400 200	600 3	800 4	1000 500 400
Un-even Aged Regeneration Delay Standards			400	600	800	1000	40	_	80	10(
ŋ		Layer	ł	2	ო	4	٢	2	e	4
		SSID		1057758	000000			1057750	00.000	
	Regen	Company ID		1057758				1057750		
	es	0	-				7	a		
	Zone Var Site Series		62				11			
	Site		_							
	Val		wk3				SBS wk1			
	C)	1	SBS				S			
	Zon		SE				SE			

APPENDIX C: REGENERATION AND FREE GROWING STOCKING STANDARDS ENHANCED STANDARDS

		(m)												N					1.4												
		Sp6			T									۲V					۲W												
		(m)			t									1.0					0.8			α	0								
	ć	Sp5												ВГ					Ы			CW/	~								
		Ht4 (m)												2.0					1.4			80	0.0								
rds		Sp4												PLI					РЦ			a V									
nda		Ht3 (m)	-	Ω.Ω				0.6						1.0					0.8		4	đ			0.8			0			0.6
Sta	-	Sp3		<u> </u>	_			Ы						CW					S CW			ā			SB			0		_	SB
ving		2 Ht2 (m)		<u>ه</u> .	╀			1 1.2						K 1.0			_		K 0.8			au ,			X 0.8		_	90	_	_	X 0.6
Grov	-	1 1) Sp2			+			6 PLI				_		4 SX		_		3	8 SX		2	A CY			4 SX		_	VO O	<u> </u>	_	0 SX
) ee.	-	141 (m)		× 0.8	+			SX 0.6				_		FDI 1.4					FDI 0.8			K F			PLI 1.4		_				LI 1.0
dFr	-	n S Sp1 h)		λ ο	╀							-					_							-			-				0 PLI
Ince	⊢	t Min WS (sph)		R R	┞			200						200					20			000	ړ ۱		200			200			200
Enhanced Free Growing Standards		Target WS (sph)	000	UUZ,T				1,000						1,200					1,000			2002	2		1,200			000 -	000,1		400
	9	A4								ĺ					LW		LW														
	Acceptable Spp	A3													CW	CW	CW			CW											
	Accept	A2											N		ЪГ	BL	SX		BL	ā		CW	SB			SB			SB		
rds		A1	PLI		ā	-			В		BL		Ц		SX	PLI	ΡLI	SX	PLI	ā	-	BL	SX	ů	2	SX	00	2	ΡL	_	SB
nda	d Spp	P3		В	∔	╞			12-17	_			S														10	18			
Sta	Preferred Spp	P2	BL	PLI	ā	+			PLI		_	_	SX		_		_	_	CW				_	2V		_	20			_	I SX
elay	đ	ш	SX	SX	Ň	+	xs -		SX	_	PLI		ED I		FDI	SX	ID1	PLI	SX	XX	-		PL	ā	_	PL	0			PL	PLI
0 n		Min WS P	600	600	007	<u>}</u>	500		400		400		600		600	600	400	400	400	400		100	100	600	200	600	000	2 2 4	400	500	100
eration Delay Standards		Min WS P&A	200	700	2002	3	200		500		500		700		200	700	500	500	500	200	2	200	200	002	3	200	200	200	500	500	200
Regen		Target (Sph)	1700	1700	1700	3	1700		1700		1700		1700		1700	1700	1700	1700	1700	1700	3	1700	1700	1700	8	1700	1700	3	1700	1700	1700
Enhanced Regen	Max	Regen Delay (yrs)	4	4	~		4		4		4		4		4	4	4	4	4	T	t	4	4	-	t	4		t	4	4	4
Enhai		SSID	1057622	1057624	1057695	001 000	1057626		1057627		1057628		1057629		1057630	1057631	1057632	1057633	1057634	1057635	000.000	1057636	1057637	1067638	000/000	1057639	1067640	010100	1057641	1057642	1057643
	_			-	+	╀		╞			-	_			_						_				_			_			
		Regen Company ID	1057622E	1057624E	10576955		1057626E		1057627E		1057628E		1057629E		1057630E	1057631E	1057632E	1057633E	1057634E	10576355		1057636E	1057637E	10576385	100/00	1057639E	10570405		1057641E	1057642E	1057643E
	CLIN	(m)	1.6	1.6	C T	2	1.0		1.0		1.0		1.6		1.6	1.6	1.0	1.0	1.0	U F	2.	1.0	1.0	00	o vi	2.0	с т	<u>.</u>	1.0	1.0	1.0
		Site Series	01/05/06/07 01/03/04/05	04		08/09/10	06/07	02/03	03	04/05	02	01/04	01/05	03/04	03	05	02	02	08/06	07	06	60	07	01	04	03	05	06	08	02	07
		Var	mc wk1	mc	Tark 1		wk1	шc	TVM	TVT	TVT	VK2	wk3	wk3	VK2	VK2	VK2	wk3	wk3	wk3	VK2	wk3	VK2	dc	dc	dc	dc	dc	dc	dc	dc
		-	ESSF ESSF	⊢+	+	+	+	ESSF			ESSF		ICH	ICH	ICH	ICH	ICH				ICH	-	ICH	SBPS	SBPS	SBPS	SBPS	SBPS	SBPS	SBPS	SBPS

					Enha	Enhanced Regener	Regen	eratio	1 Del	ay Sta	ration Delay Standards	ds			Enh	ance	d Fre	e GI	ijwo.	Enhanced Free Growing Standards	and	ards					
			MITD			Max				Preferred Spp	ed Spp	Acc	Acceptable Spp	Spp	ŀ					_		-					C.
Zone	Var	Site Series		Regen			Target	MIN	Min						- Larget	of Min		Ŧ	CNO	Ht2 C	Cn2 Ht3	t3 cn4	Ht4	C L L	Ht5 0	She	Ht6
				Company ID	SSID	Delay (yrs)	(Sph)	1000	ws ⊓	P1 P2	5 B3	A1 /	A2 A3	3 A4	(uds)				1000					2			(E
-	цш	04/07/08	2.0	1057166E	1057166	4	1700	200	600	FDI SX	X	BL 1	LW	-								_					
	mk1	04																									
	WK1	03																									
	dw3	04	2.0	1057167E	1057167	4	1700	700	600	PLI FDI	5	SX	Z														
	mw	03																									
	wk3	03																									
-	dw2	03/04	2.0	1057168E	1057168	4	1700	700	700	PLI FDI	10	LW	_	_													
	hh	01/05/06														002		00	Z	ц с			, ,	Ň	0		
-	dw3	08													54,1		_		5					ľ	D.4		
-	mk1	01/05/07																									
-	mw	01/04/06/08	00	10571 BOF	1057160	~	1700	200	002		CY FUI	IV/															
_	WK1	01/04/05	n v	1001 1091	201 /001	t	3	2001																			
-	dw2	01/05/06																									
-	dw3	01/06																									
	dk	01/04/05/06											_		_												
· · · · · · · · ·	dw2	60/80	2.0	1057170E	1057170	4	1700	700	600	PLI SX	X FDI	BL L	LW	_		_	_				_	_			-		
	6W3	07																									
-	mk1	08																									
	mw	05/07	2.0	1057171E	1057171	4	1700	700	600	PLI SX	×	ВГ															
1	wk1	06/07/08																									
	WK3	01/04/06/07																									
-	dk	03																									
-	dw2	07	2.0	1057172E	1057172	4	1700	700	600	PLI		SX	SB														
-	WK1	12									_				1,200	200	0 PLI	2:0	XS	1.0 E	BL 1.0	O SB	3 1.0				
SBS	dқ	08	2.0	1057173E	1057173	4	1700	700	700	PLI SX	×																
	dw3	03																									
-	mk1	02/03	2.0	1057174E	1057174	4	1700	700	600	PLI		SX															
SBS	vk	02											_														
-	dw3	05								_																	
	mk1	06	2.0	1057175E	1057175	4	1700	700	600	PLI SB	m	SX															
SBS	WK3	05								_			_			_	_			_							

Min WS P&A PAA Min WS WS PAA Pretent PAA 700 600 PLI 700 900 PLI	ID SSID E 1057176 E 1057176 E 1057177 E 1057179 E 1057180 E 1057180 E 1057182 E 1057184	Regen Company 1057176 1057173 1057173 1057182 1057182 1057183
Min Min WS P P1 600 PLI 600 PLI 600 FDI 600 SX 400 PLI 500 PLI 400 PLI 400 PLI 400 PLI 400 PLI 100 PLI 100 PLI		ID SSID Regen Delay (yrs) E 1057176 4 E 1057177 4 E 1057179 4 E 1057182 4 E 1057183 4 E 1057182 4 E 1057183 4
600 PLI 600 PLI 600 PLI 600 FDI 600	0021 0021 0021 0021 0021 0021 0021 0021	1057176 4 1700 1057177 4 1700 1057178 4 1700 1057179 4 1700 1057180 4 1700 1057180 4 1700 1057182 4 1700 1057182 4 1700 1057182 4 1700 1057183 4 1700 1057184 4 1700
600 PLI 600 FDI 600 FDI 600 SX 400 PLI 400 PLI 400 PLI 400 PLI	0021 0071 0071 0071 0071	1057177 4 1700 1057178 4 1700 1057179 4 1700 1057180 4 1700 1057180 4 1700 1057182 4 1700 1057183 4 1700 1057183 4 1700 1057183 4 1700 1057184 4 1700
600 PLI 600 FDI 600 SX 400 PLI 700 PLI 700 PLI 400 PLI 400 PLI	0021 0071 0071 0071	1057178 4 1700 1057179 4 1700 1057180 4 1700 1057182 4 1700 1057182 4 1700 1057183 4 1700 1057183 4 1700 1057183 4 1700 1057184 4 1700
600 FDI 600 SX 400 PLI 400 PLI 500 PLI 400 PLI 400 PLI		1057179 4 1057180 4 1057182 4 1057183 4 1057183 4 1057184 4
600 SX 400 PLI 400 PLI 500 PLI 500 PLI 400 PLI		1057180 4 1057182 4 1057183 4 1057183 4 1057184 4
400 PLI 400 PLI 500 PLI 400 PLI 400 PLI		1057182 4 1057183 4 1057184 4
400 PLI 400 PLI 500 PLI 400 PLI		1057183 4 1057184 4
400 PLI 500 PLI 400 PLI	1700	1057184 4 1700
400 PLI	1700	100/104 + 100/001
500 PLI 400 PLI	1700	
400 PLI		4 1700
400 PLI		
400 PLI		
	1700	1700
+		
┝		
SUD SUD PUL SY	4 1700	
	2	
500 400 PII	4 1700 5	1700
2	2	
SOD ADD CY	1700 5	1700
400	3	103/464 4 1/00
0 400 SX	4 1700 500	1700
SOD ADD DI SY	4700 5	1700
400 LE		103/463
500 400 PLI SX	4 1700	
500 400 PLI	4 1700	1700

					Enhal	Enhanced Reger	legen	neration Delay Standards	De	ay S	tand	ards			-	Enhanced Free Growing Standards	sed F	-ree	Gro	ving	Sta	nda	rds					
			MITD	8		Мах		Alin		Prefe	Preferred Spp	d	Accept	Acceptable Spp	٥		6 din	-	-	-	-	e e			-	č.		9
Zone	Var	ar Site Series		Regen Company ID	SSID	Regen Delay (yrs)	Target (Sph)	WS P&A	Min WSP P1		P2 F	P3 A1	A2	A2 A3 A4	A4	(sph) (WS Sp1 (sph)	Sp1	Ht Sp2 Ht Sp3 Ht Sp4 Ht Sp5 (m) (m) Sp2 (m) (m) Sp4 (m)	۲ <u>۳</u>	Sp3	Ê Î	Sp4	19 E	sp5 (i		Sp6	Hte (II)
SBS	Ą	60 ×	1.0	1057498E	1057498	4	1700	200	100	ΡLI	┢	SB	~		F	┢				_	_				-	-		Γ
SBS	dw2	11																										
SBS	мш	w 10													_													
SBS	dk	10	0	10571005	1067400	~	1700	000			CV	a			_	UOV	000	10		~ >	0	0						
SBS	6WD	10	<u>.</u>		001 000	r	3	200	2		5	5	-					2	t t	; <	2							
SBS	mk1	(1 10													_													
SBS	Wk1	11 11									_																	
SBS	vk	K 08	1.0	1057501E	1057501	4	1700	200	100	SX		PLI	I SB				4										_	
SBS	mc3	06 06	¢,	10575095	1067600		1700	000			c V	CD CD				OOF	000	1 10	DOM DIL 1 O CV 0.6 CP	~	0	0			_	-		
SBS	mc2	12 12	0.1		200 200	t	201	200	201		< 2	5	_				3	1	i V	· ·	20	0.0						
SBS	vk	K 51	1.0	1057503E	1057503	4	1700	200	100	SX		ΡL	PLI BL SB	SB		400	0	PLI	0 PLI 1.4 SX 0.8 BL 0.8 SB	X 0.	3 BL	0.8	SB	0.8			_	
	ĺ										ĺ																	ĺ

APPENDIX D:AGREEMENT K1N REGENERATION AND FREE GROWING STOCKING STANDARDS

Definitions:

- 1. Block: for the purposes of these Stocking Standards, a "block" is the NAR comprised of one or more Standards Units.
- 2. Deciduous block: where pre-harvest deciduous tree species comprise greater than 50% of the gross inventory timber volume of the block.
- **3.** Coniferous block: where pre-harvest coniferous species comprise 50% or more of the gross inventory timber volume of the block.

Silviculture Standards Decision Key

- 1. Cutting Permit: classify original block as deciduous or coniferous for stocking standards
 - 1.1 50% or more coniferous gross inventory volume = coniferous stocking standards.
 - 1.2 >50% deciduous gross inventory volume = deciduous stocking standards.
- 2. Regeneration Delay RESULTS Submission: confirm or revise internal block stratification as deciduous or coniferous standard units for stocking standards.
 - 2.1 Coniferous Standards Units: meet coniferous stocking standards at regeneration delay
 - 2.2 Deciduous Standards Units: meet deciduous stocking standards at regeneration delay
- 3. Free Growing RESULTS Declaration: confirm or revise internal block stratification as deciduous or coniferous standard units for stocking standards.
 - 3.1 Coniferous Standards Units: meet coniferous stocking standards at free growing
 - 3.2 Deciduous Standards Units: meet deciduous stocking standards at free growing
 - 3.3 Maintain the original proportion of NAR in hectares of deciduous and coniferous standard units on the cumulative harvested land base, within a tolerance of +/- 25% of the harvested NAR.

Deciduous and Coniferous Stand Management:

- At the time of regeneration delay milestone submission openings may be stratified into deciduous or coniferous standard units for the purpose of managing to free growing. When an opening re-stratification is entered into RESULTS at the time of regeneration delay milestone submission the re-stratified standard units define what specific portions of the entire opening meet either deciduous or coniferous stocking standards.
- At the time of free growing declaration openings may be re-stratified to reflect species changes that occur since regeneration delay milestone submission. When an opening re-stratification is entered into RESULTS at the time of free growing declaration the re-stratified standard units define what specific portions of the entire opening meet either deciduous or coniferous stocking standards.
- Maintain the original proportion of NAR in hectares of deciduous and coniferous standard units on the harvested land base, within a tolerance of +/- 25% of the harvested NAR. This forest level stand type target is cumulative for the entire harvested area of the licence.
- For submesic site series SBSmk1 03 and 04 and SBSdw3 04 and 05: Sx is a preferred species.
- Western larch (Lw) may be considered an acceptable species up to a maximum of 10% of the silviculture label on standard units where it is ecologically suitable relative to climatic conditions and local site characteristics.

Deciduous Stand Management:

- The deciduous stand stocking standards are detailed in the following tables, the second row of each site series.
- All coniferous tree species listed in tables for a particular biogeoclimatic zone/subzone and site series are considered acceptable at regeneration delay and at free growing.
- Deciduous stems do not contribute towards the maximum number of trees allowed per hectare in a free growing stand (maximum density).

Coniferous Stand Management:

- The coniferous stand stocking standards are detailed in the following tables, the first row of each site series.
- At free growing, acceptable coniferous species are considered preferred.
- Deciduous tree species will not be considered as competition to the coniferous crop trees at free growing.

Additional Stocking Standards Criteria:

- The maximum countable conifer stems per hectare in all site series is 20,000 for stands consisting of 80% or greater pine species and 10,000 for other coniferous species. These coniferous densities apply to the coniferous component only.
- The regeneration delay period is 7 years on all blocks.

Stand Free Crop Site RESULTS Well Spaced Stems Species Tree Management Growing Min. Ht Series per ha ID # Size Type (yr) TSS MSS Min @ Free Vs MSS Pref. Pref. Hor Growing Compet Pref Acc Pref. Late Acc. Acc. (m) (m) (%) 01 Coniferous PI Sx BI 1200 600 700 20 PI 2.0 150 1057761 1.6 Fd Sx 1.0 Fd 1.4 PI Sx 2000 1000 1200 1.6 20 BI 1.0 150 At Ep 1057762 Deciduous Fd Bl At 1.5 Ep 1.5 ΡI 02 Coniferous 1200 600 700 20 PI 2.0 150 1057763 Sx 1.6 Sx 1.0 At 1.5 Deciduous At PI Sx 2000 1000 1200 1.6 20 150 1057764 PI Sx 600 700 03 Coniferous 1200 1.6 20 PI 2.0 150 1057765 Sx 1.0 Deciduous At Sx ΡI 2000 1000 1200 20 150 1057766 1.6 At 1.5 04 Coniferous Fd Pl BI 1200 600 700 20 Fd 1.4 150 1057767 1.6 PI 2.0 Sx Sx 1.0 Fd Pl 2000 1000 1200 1057768 Deciduous At Ep 1.6 20 BI 1.0 150 Sx BI At 1.5 Ep 1.5 05 Coniferous PI Sx BI 1200 600 700 20 150 1057770 1.6 PI 2.0 Fd Sx 1.0 Fd 1.4 Deciduous PI Sx 2000 1000 1200 20 BI 1.0 150 1057773 At Ep 1.6 At 1.5 Fd Bl Ep 1.5 Coniferous ΡI 1200 600 700 PI 2.0 1057774 06 Sx 1.6 20 150 Sb Sx 1.0 Sb 1.0 1200 At PI Sx 2000 1000 1.6 20 150 1057776 Deciduous At 1.5 Sb 07 PI Sx 1200 600 700 PI 2.0 150 1057778 Coniferous BI 1.6 20 Fd Sx 1.0 Fd 1.4 PI Sx 2000 1000 1200 1.6 20 BI 1.0 150 Deciduous At Ep 1057780 Act Fd Bl At 1.5 Ep 1.5 Act 1.5 700 80 Coniferous Sx Pl BI 1200 600 1.6 20 Sx 1.0 150 1057782 PI 2.0 BI 1.0 Sx Pl 2000 1000 1200 20 Deciduous At Ep 1.6 150 1057784 At 1.5 Act BI Ep 1.5 Act 1.5 09 Coniferous Sx Pl BI 1000 400 500 1.0 20 Sx 0.8 150 1057786 PI 1.4 BI 0.8 At 1.5 At Sx Pl 1200 800 1000 20 1057788 Deciduous 1.0 150 Act 1.5 Act BI

Table 1 - SBS mk1¹

ſ	10	Coniferous	PI Sb	400	200	200	1.0	20	PI 1.4	150	1057791
			Sx						Sb 0.8		
									Sx 0.8		
					1						ĺ

¹ Source: Reference Guide for FDP Stocking, Prince George Forest Region, Dec. 18, 2002 and revisions.

		1				Table 2 ·	- 202 II		1		
Site Series	Stand Management Type	Spec	cies		paced S per ha			Free Growing (yr)	Min. Ht	Crop Tree Size	RESULTS ID #
		Pref.	Acc	TSS Pref. Acc.	MSS Pref.	MSS Pref. Acc.	Min Hor (m)	Late	@ Free Growing (m)	Vs Compet (%)	
01	Coniferous	Fd Pl Sx	BI	1200	600	700	1.6	20	PI 2.0 Sx 1.0 Fd 1.4	150	1057800
	Deciduous	At Ep Act	PI Sx Fd BI	2000	1000	1200	1.6	20	Bl 1.0 At 1.5 Ep 1.5 Act 1.5	150	1057802
02	Coniferous	Fd Pl		1000	400	500	1.6	20	Fd 1.0 Pl 1.4	150	1057804
	Deciduous	At Ep	Fd Pl	1200	800	1000	1.6	20	At 1.5 Ep 1.5	150	1057807
03	Coniferous	Fd Pl Sx	BI	1000	400	500	1.6	20	Fd 1.0 Pl 1.4	150	1057809
	Deciduous	At Ep	Fd Pl Sx Bl	1200	800	1000	1.6	20	Sx 0.8 Bl 0.8 At 1.5 Ep 1.5	150	1057810
04	Coniferous	Fd	Sx Bl	1200	600	700	1.6	20	Fd 1.4 Sx 1.0 Bl 1.0	150	1057811
	Deciduous	At Ep	Fd Sx Bl	2000	1000	1200	1.6	20	At 1.5 Ep 1.5	150	1057813
05	Coniferous	PI Sx Fd	BI	1200	600	700	1.6	20	PI 2.0 Sx 1.0 Fd 1.4	150	1057815
	Deciduous	At Ep Act	PI Sx Fd BI	2000	1000	1200	1.6	20	Bl 1.0 At 1.5 Ep 1.5 Act 1.5	150	1057816
06	Coniferous	PI Sx Fd	BI	1200	600	700	1.6	20	PI 2.0 Sx 1.0 Fd 1.4	150	1057814
	Deciduous	At Ep Act	PI Sx Fd BI	2000	1000	1200	1.6	20	BI 1.0 At 1.5 Ep 1.5 Act 1.5	150	1057812
07	Coniferous	Sx Fd	BI	1200	600	700	1.6	20	Sx 1.0 Fd 1.4 Bl 1.0	150	1057808
	Deciduous	At Ep Act	Sx Fd Bl	2000	1000	1200	1.6	20	At 1.5 Ep 1.5 Act 1.5	150	1057806

Table 2 - SBS mh¹

08	Coniferous	Fd Sx	BI	1200	600	700	1.6	20	Sx 1.0 Fd 1.4	150	1057805
									BI 1.0		
	Deciduous	At Ep	Sx	2000	1000	1200	1.6	20	At 1.5	150	1057803
		Act	Fd						Ep 1.5		
			BI						Act 1.5		
09	Coniferous	Sx	BI	1000	400	500	1.0	20	Sx 0.8 BI 0.8	150	1057801
									Act 1.5		
	Deciduous	Act	Sx	1200	800	1000	1.6	20		150	1057799
			BI								

¹ Source: Reference Guide for FDP Stocking, Prince George Forest Region, Dec. 18, 2002 and revisions.

Site	Stand				paced S			Free		Crop	RESULTS
Series	Management Type	Spee	cies		per ha			Growing (yr)	Min. Ht	Tree Size	ID #
		Pref.	Acc	TSS Pref. Acc.	MSS Pref.	MSS Pref. Acc.	Min Hor (m)	Late	@ Free Growing (m)	Vs Compet (%)	
01	Coniferous	PI Sx Fd		1200	600	700	1.6	20	PI 2.0 Sx 1.0 Fd 1.4	150	1057789
	Deciduous	At Ep	PI Sx Fd	2000	1000	1200	1.6	20	At 1.5 Ep 1.5	150	1057790
02	Coniferous	Fd Pl	Sx	1000	400	500	1.6	20	Fd 0.8 Pl 1.4	150	1057792
	Deciduous	At	Fd Pl Sx	1200	800	1000	1.6	20	Sx 0.8 At 1.5	150	1057793
03	Coniferous	PI	Sx	1200	600	700	1.6	20	PI 2.0 Sx 1.0	150	1057794
	Deciduous	At	PI Sx	2000	1000	1200	1.6	20	At 1.5	150	1057795
04	Coniferous	Fd Pl Sx		1200	600	700	1.6	20	Fd 1.4 Pl 2.0 Sx 1.0	150	1057796
	Deciduous	At Ep Sx	Fd Pl	2000	1000	1200	1.6	20	At 1.5 Ep 1.5	150	1057797
05	Coniferous	PI Sx	Sb	1200	600	700	1.6	20	PI 2.0 Sx 1.0 Sb 1.0	150	1057798
	Deciduous	At Sx	PI Sb	2000	1000	1200	1.6	20	At 1.5	150	1057769
06	Coniferous	PI Sx Fd	BI	1200	600	700	1.6	20	PI 2.0 Sx 1.0 Fd 1.4	150	1057771
	Deciduous	At Ep Act	PI Sx Sb	2000	1000	1200	1.6	20	Bl 1.0 At 1.5 Ep 1.5 Act 1.5	150	1057772
07	Coniferous	Sx Pl Fd	BI	1200	600	700	1.6	20	PI 2.0 Sx 1.0 Fd 1.4	150	1057775

Table 3 - SBS dw3¹

	Deciduous	At Ep Act	Sx Pl Fd	2000	1000	1200	1.6	20	Bl 1.0 At 1.5 Ep 1.5	150	1057777
			BI						Act 1.5		
08	Coniferous	Sx Pl Fd	BI	1200	600	700	1.6	20	Sx 1.0 PI 2.0 Fd 1.4	150	1057779
	Deciduous	At Ep Act	Sx Pl Fd Bl	2000	1000	1200	1.6	20	BI 1.0 At 1.5 Ep 1.5 Act 1.5	150	1057781
09	Coniferous	PI Sx	BI	1000	400	500	1.0	20	PI 1.4 Sx 0.8 BI 0.8	150	1057783
	Deciduous	At Ep Act	PI Sx BI	1200	800	1000	1.6	20	At 1.5 Ep 1.5 Act 1.5	150	1057785
10	Coniferous	PI Sx Lt Sb		400	200	200	1.0	20	PI 1.4 Sx 0.8 Lt 0.8 Sb 0.8	150	1057787

¹ Source: Reference Guide for FDP Stocking, Prince George Forest Region, Dec. 18, 2002 and revisions.

Table 1 Notes: For site series 03 and 04: For deciduous stands, Sx is a preferred species due to shade tolerance in deciduous dominant stands.

For site series 09 & 10: minimum intertree distance is reduced to allow for microsite selection and mounding.

Table 2 Notes: For site series 09: minimum intertree distance is reduced to allow for microsite selection and mounding.

Table 3 Notes: For site series 04 and 05: For deciduous stands, Sx is a preferred species due to shade tolerance in deciduous dominant stands.

For site series 09 and 10: minimum intertree distance is reduced to allow for microsite selection and mounding.

						Regen	neration Delay Standards	n De	lay S	tand	lards	6			Free	Gro	wing	Free Growing Standards	ndar	ds			
-	-		MITD	M		Max			Prete	rred Sp	d	Acceptable Spp		Tomot	Min								
e C	BIK ID	SU	Ê	Val	Regen Company ID		Ain WS P&A	WS P	ā	8	P3 A	Min WS Min P&A WSP P1 P2 P3 A1 A2 A3	FG Company ID	WIS WS Sp1 HI Sp2 HI Sp3 HI Sp4 HI Sp5 HI (sph) (sph) (sp2 (m) Sp3 (m) Sp4 (m) Sp5 (m)	WS (hds)	Sp1	s FÊ	월 월	8	₽Ê	Sp4	₹Ê	3g 1
D10	KUZ156	A		Γ				ľ								L	•					t"	L
D10	KUZ157	×	2.0	7	SBS RD34	4	700 600 PLI SX FDI LW	8	2	3	ē	N	SBSFG12 1,200 700 PLI 20 SX 1.0 FDI 1.4 BL 1.0 LW 1.4	1.20	8	2	20	ž	0	4.	허	9	×.
D10	KUZ304	A																					
D10) KUZ163	A I	2.0	7	SBS RD35	4	200	600	F	š	Ē	.T	SBS FG13	1,200	700	Ч	20 SX	SX 1.0	DI FDI	1.4	ᆸ	1.0	Ŀ
ß	CUN441	A	2.0	7	SBS RD36	4	200	600	Ы	SX	٣	BL LW	SBS FG14 1,200	1,200	700	Ы	1.6	700 PLI 1.6 SX 0.8 BL 0.8 SB 0.8 LW 1.0	BL	8.0	SB	0.8	LW 1

APPENDIX E: STANDARD UNIT SPECIFIC REGENERATION AND FREE GROWING STOCKING STANDARDS

APPENDIX F: FPRA SECTION 196.1 BLOCKS SUBSEQUENTLY DECLARED UNDER FPPR SECTION 14.4 IN FEBRUARY 2006 FSP

Agreement Holder	BLOCK ID	SUPPLY BLK	FDU
Canadian Forest Products Ltd.	0116 002	Н	A
Canadian Forest Products Ltd.	0731 002	Н	A
Canadian Forest Products Ltd.	0731 003	Н	A
Canadian Forest Products Ltd.	0731 004	Н	A
Canadian Forest Products Ltd.	0746 001	Н	А
Canadian Forest Products Ltd.	0746 003	Н	A
Canadian Forest Products Ltd.	0746 004	Н	А
Canadian Forest Products Ltd.	0746 005	Н	A
Canadian Forest Products Ltd.	FAL047	В	А
Canadian Forest Products Ltd.	HER001	Н	A
Canadian Forest Products Ltd.	HER033	Н	А
Canadian Forest Products Ltd.	HER034	Н	А
Canadian Forest Products Ltd.	HER035	Н	А
Canadian Forest Products Ltd.	LIO007	В	А
Canadian Forest Products Ltd.	LIO008	В	А
Canadian Forest Products Ltd.	LIO011	В	А
Canadian Forest Products Ltd.	LIO012	В	А
Canadian Forest Products Ltd.	LIO013	В	А
Canadian Forest Products Ltd.	LIO014	В	А
Canadian Forest Products Ltd.	LIO015	В	А
Canadian Forest Products Ltd.	LIO016	В	А
Canadian Forest Products Ltd.	OTT001	Н	А
Canadian Forest Products Ltd.	OTT002	Н	А
Conifex Inc.	PUR045	В	А
Conifex Inc.	PUR085	В	А
Conifex Inc.	PUR130	В	А
Conifex Inc.	PUR183	В	А
Conifex Inc.	PUR203	В	А
Canadian Forest Products Ltd.	SAL085	С	А
Conifex Inc.	TAK452	В	Α
Canadian Forest Products Ltd.	VAL001	В	А

APPENDIX G:FPRA SECTION 196.2 BLOCKS SUBSEQUENTLY DECLARED UNDER FPPR SECTION 14.4 IN FEBRUARY 2006 FSP

Agreement Holder	BLOCK ID	SUPPLY BLK	FDU
Carrier Lumber Ltd.	853-1	Н	А
Carrier Lumber Ltd.	854-3	Н	Α
Carrier Lumber Ltd.	854-4	Н	А
Carrier Lumber Ltd.	854-5	Н	A
Carrier Lumber Ltd.	854-4 Access Road	Н	A
Conifex Inc	428002	С	A
Conifex Inc	428003	С	А
Conifex Inc	428004	С	А
Canadian Forest Products Ltd.	0002_052	Т	TFL 30
Canadian Forest Products Ltd.	0266_001	G	А
Canadian Forest Products Ltd.	0267_002	G	А
Canadian Forest Products Ltd.	0271_002x	G	А
Canadian Forest Products Ltd.	0271_004x	G	А
Canadian Forest Products Ltd.	0746_002	Н	А
Canadian Forest Products Ltd.	0895_001	В	А
Canadian Forest Products Ltd.	240/002	В	А
Canadian Forest Products Ltd.	483/081	F	А
Canadian Forest Products Ltd.	AVE003	Т	TFL 30
Canadian Forest Products Ltd.	BOO150	С	А
Canadian Forest Products Ltd.	BOO200	С	Α
Canadian Forest Products Ltd.	CAR002	E	А
Canadian Forest Products Ltd.	CAR006	E	A
Canadian Forest Products Ltd.	CAR413	С	А
Canadian Forest Products Ltd.	CAR414	С	А
Canadian Forest Products Ltd.	CHU015	E	А
Canadian Forest Products Ltd.	FLU036_FSW	Т	TFL 30
Canadian Forest Products Ltd.	FLU037_FSW	Т	TFL 30
Canadian Forest Products Ltd.	FLU038_FSW	Т	TFL 30
Canadian Forest Products Ltd.	FLU039_FSW	Т	TFL 30
Canadian Forest Products Ltd.	FLU041_FSW	Т	TFL 30
Canadian Forest Products Ltd.	GIS046	Т	TFL 30
Canadian Forest Products Ltd.	GOV121	G	А
Canadian Forest Products Ltd.	GOV122	G	А
Canadian Forest Products Ltd.	HER002	Н	А
Canadian Forest Products Ltd.	HER003	Н	А
Canadian Forest Products Ltd.	HER004	Н	А
Canadian Forest Products Ltd.	HER005	Н	А
Canadian Forest Products Ltd.	HER006	Н	Α
Canadian Forest Products Ltd.	HER007	Н	Α

Agreement Holder	BLOCK ID	SUPPLY BLK	FDU
Canadian Forest Products Ltd.	HER008	Н	A
Canadian Forest Products Ltd.	HER023	Н	А
Canadian Forest Products Ltd.	HER025	Н	A
Canadian Forest Products Ltd.	HER036 A25	Н	А
Canadian Forest Products Ltd.	HER037 A25	Н	А
Canadian Forest Products Ltd.	HER038 A25	Н	А
Canadian Forest Products Ltd.	HER039 A25	Н	A
Canadian Forest Products Ltd.	HER040 A25	Н	А
Canadian Forest Products Ltd.	HER041	Н	А
Canadian Forest Products Ltd.	HER042	Н	А
Conifex Inc	100161	В	A
Conifex Inc	101167	В	A
Conifex Inc	101168	В	Α
Canadian Forest Products Ltd.	LIO009	B	A
Canadian Forest Products Ltd.	LIO010	B	A
Canadian Forest Products Ltd.	LIO029	B	A
Canadian Forest Products Ltd.	LIO031	B	A
Canadian Forest Products Ltd.	LIO032	B	A
Canadian Forest Products Ltd.	LIO033	B	A
Canadian Forest Products Ltd.	LOV063	B	A
Canadian Forest Products Ltd.	MOS264	C	A
Canadian Forest Products Ltd.	MTM027	F	A
Canadian Forest Products Ltd.	MTM030	F	A
Canadian Forest Products Ltd.	OLS012 FSW	Т	TFL 30
Canadian Forest Products Ltd.	OMI022	В	A
Canadian Forest Products Ltd.	OMI025	В	A
Canadian Forest Products Ltd.	PAS061	Т	TFL 30
Canadian Forest Products Ltd.	PEL162	I	А
Canadian Forest Products Ltd.	PEL221	F	А
Canadian Forest Products Ltd.	PIN059	G	А
Canadian Forest Products Ltd.	PIN061 A25	G	А
Canadian Forest Products Ltd.	PIN102	G	А
Conifex Inc	PUR039	В	A
Conifex Inc	PUR042	В	A
Conifex Inc	PUR077	В	A
Conifex Inc	PUR113	В	A
Conifex Inc	PUR129	В	A
Conifex Inc	PUR149	В	A
Conifex Inc	PUR173	В	A
Conifex Inc	PUR175	В	A
Conifex Inc			

Agreement Holder	BLOCK ID	SUPPLY BLK	FDU
Conifex Inc	PUR188	В	А
Conifex Inc	PUR197	В	А
Conifex Inc	PUR198	В	А
Canadian Forest Products Ltd.	RAI050_FSW	Т	TFL 30
Canadian Forest Products Ltd.	RAI056_FSW	Т	TFL 30
Canadian Forest Products Ltd.	RIK150	С	А
Canadian Forest Products Ltd.	SAL030	С	А
Canadian Forest Products Ltd.	SAL084	С	А
Canadian Forest Products Ltd.	SAL093	С	А
Canadian Forest Products Ltd.	SEE051_FSW	Т	TFL 30
Canadian Forest Products Ltd.	SEE053_FSW	Т	TFL 30
Canadian Forest Products Ltd.	SEE057_FSW	Т	TFL 30
Conifex Inc	TAK299	В	А
Conifex Inc	TAK405	В	Α
Conifex Inc	TAK409	В	А
Conifex Inc	TAK421	В	А
Conifex Inc	TAK424	В	А
Conifex Inc	TAK444	В	А
Conifex Inc	TAK447	В	А
Conifex Inc	TAK448	В	А
Conifex Inc	TAK454	В	А
Conifex Inc	TAK455	В	А
Canadian Forest Products Ltd.	TAT055	Т	TFL 30
Canadian Forest Products Ltd.	TCH023	В	А
Canadian Forest Products Ltd.	VAL002	В	А
Canadian Forest Products Ltd.	VAL004	В	А
Canadian Forest Products Ltd.	VAL010	В	Α
Canadian Forest Products Ltd.	VAL011	В	А
Canadian Forest Products Ltd.	VAL013	В	Α
Conifex Inc	VAL054	В	А
Conifex Inc	VAL156	В	А
Conifex Inc	VAL157	В	А
Conifex Inc	VAL181	В	А
Conifex Inc	VAL182	В	А
Canadian Forest Products Ltd.	WMC053	Т	TFL 30

APPENDIX H: FOREST STEWARDSHIP PLAN MAPS

Summary of FSP Maps

Map Number	Map Reference				
1	Natural Disturbance Units within the PG TSA				
2	PG Forest District Merged BEC Units				
3	FSJ Forest District Merged BEC Units				
4	TFL30 Old Forest Areas by BEC				
5a and 5b	K1N Old Forest Areas by BEC				
6	6 N2E Old Forest Areas by BEC				
7	OGMAs within the Prince George Forest District				
8	8 The Herrick Old Growth Reserve Area.				
N/A	FSP Content Maps – see map roll				

